



Gila County Elections
Precinct Map

Canyon Day Page 1 of 1

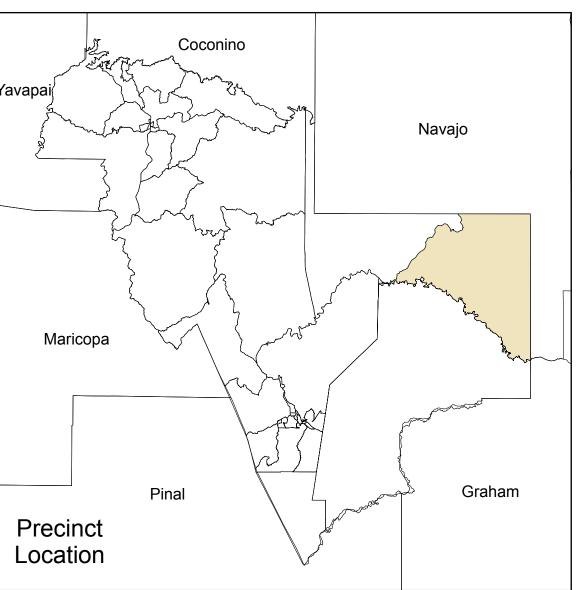
Supervisor District: 3
GCC District: 5

Disclaimer:

This map is for informational purposes only and is created from a variety of datasets. Gila County is not liable for errors, inaccuracies or omissions and shall be held harmless from and against all damage, loss or liability arising from any use of this exhibit.

For questions regarding conflicting or confusing boundary lines please contact the Gila County Elections department for clarification.

Created 03/10/2012 by Gila County GIS



Legend


—— Other Roads

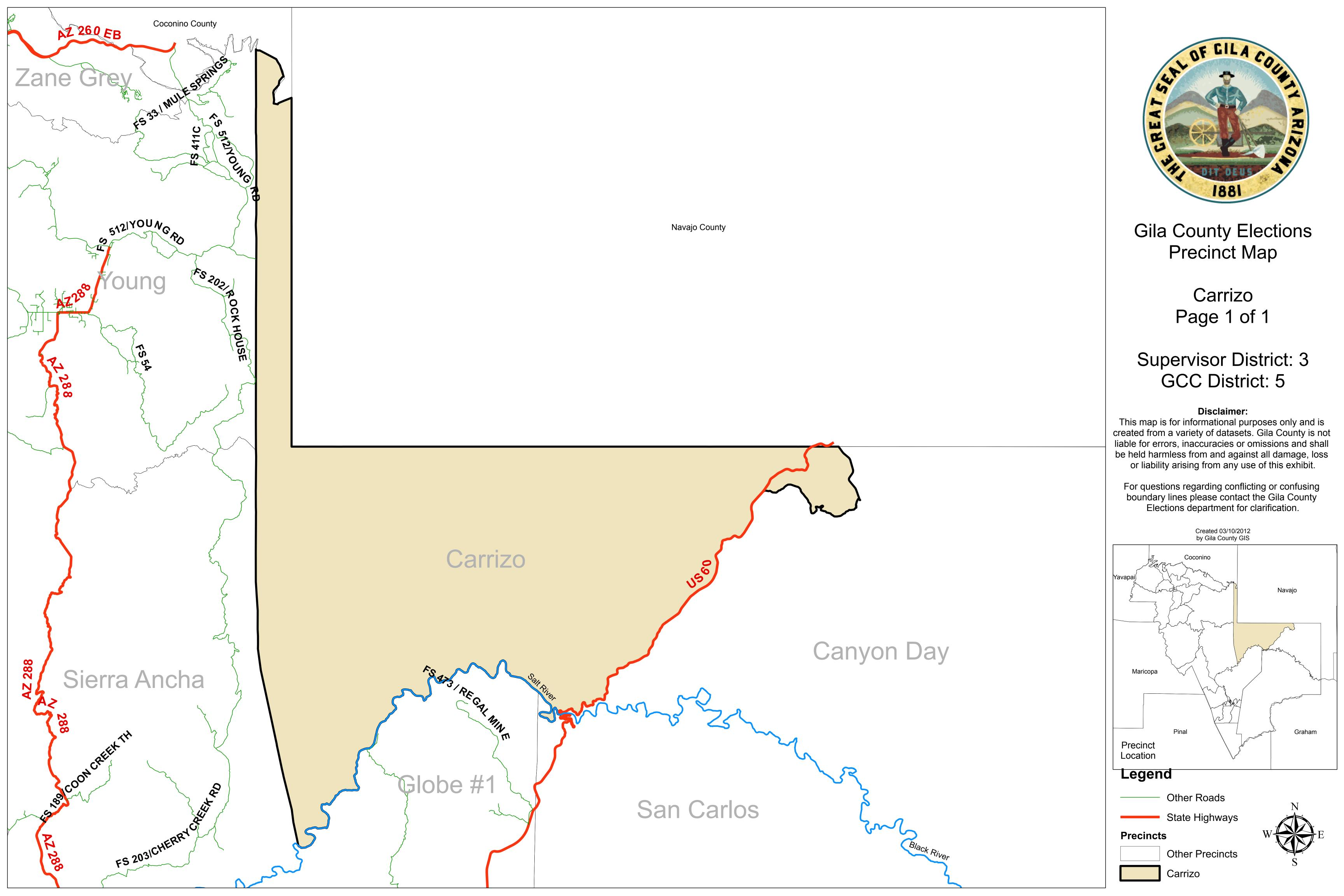
State Highways

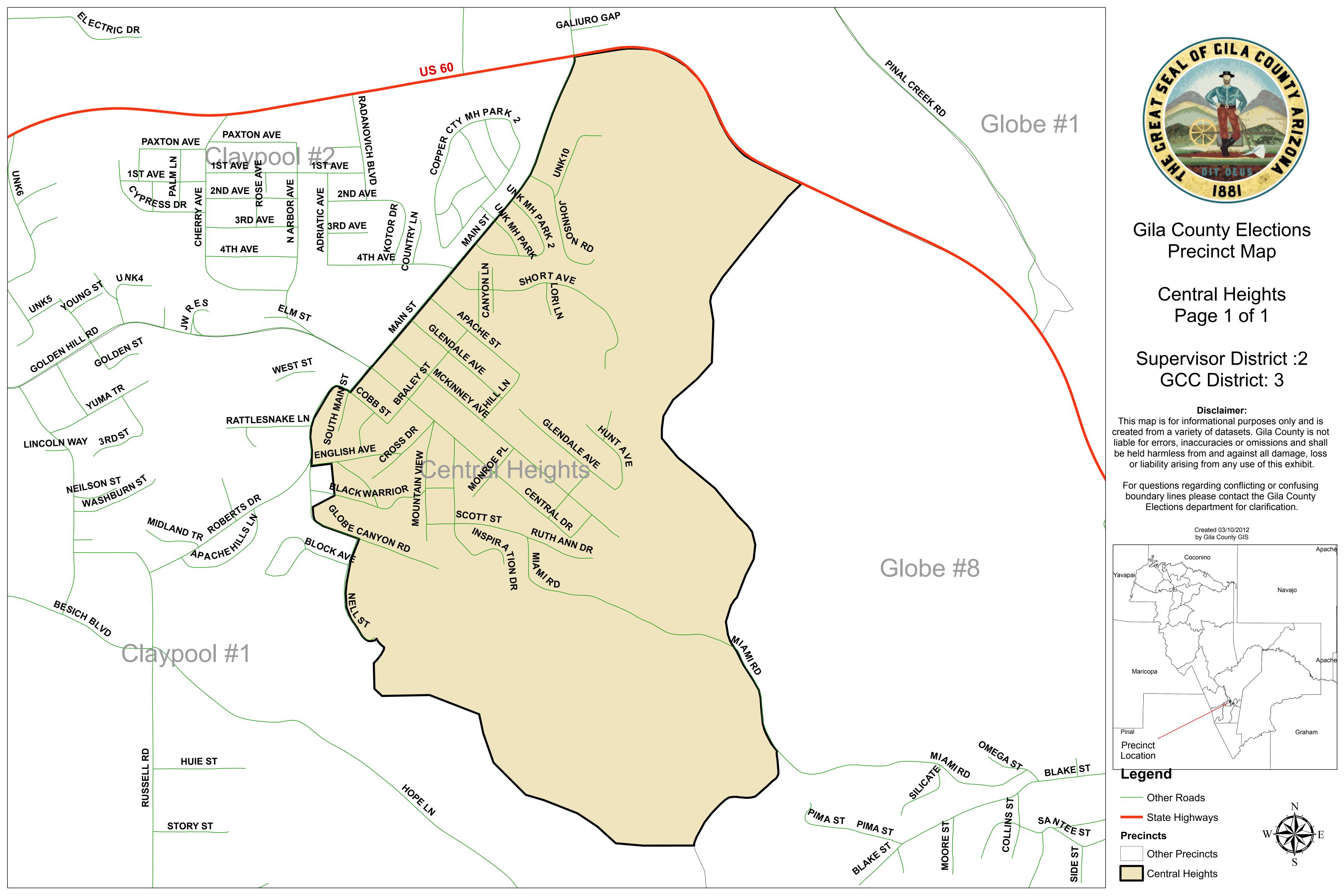
Precincts

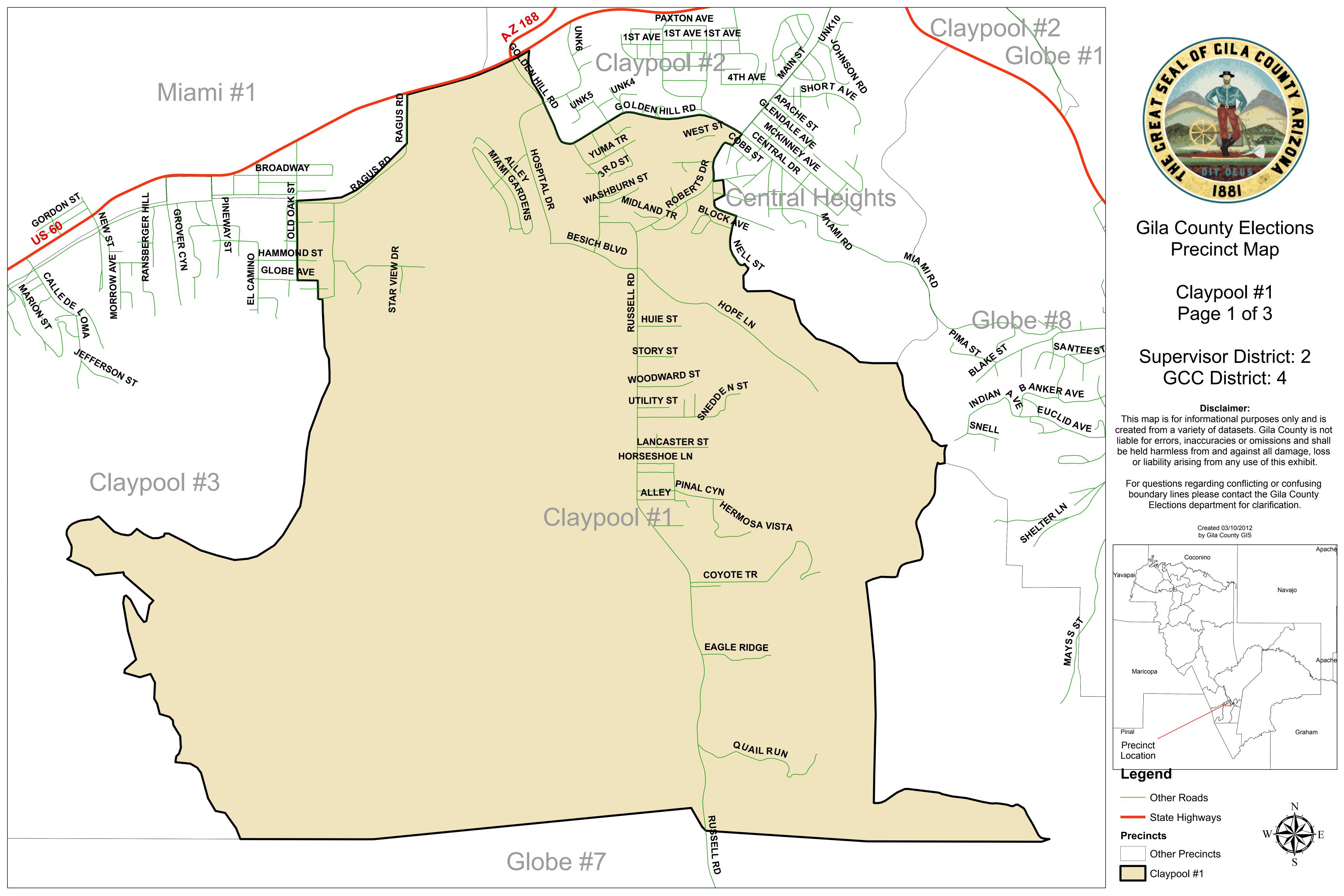
Other Precincts

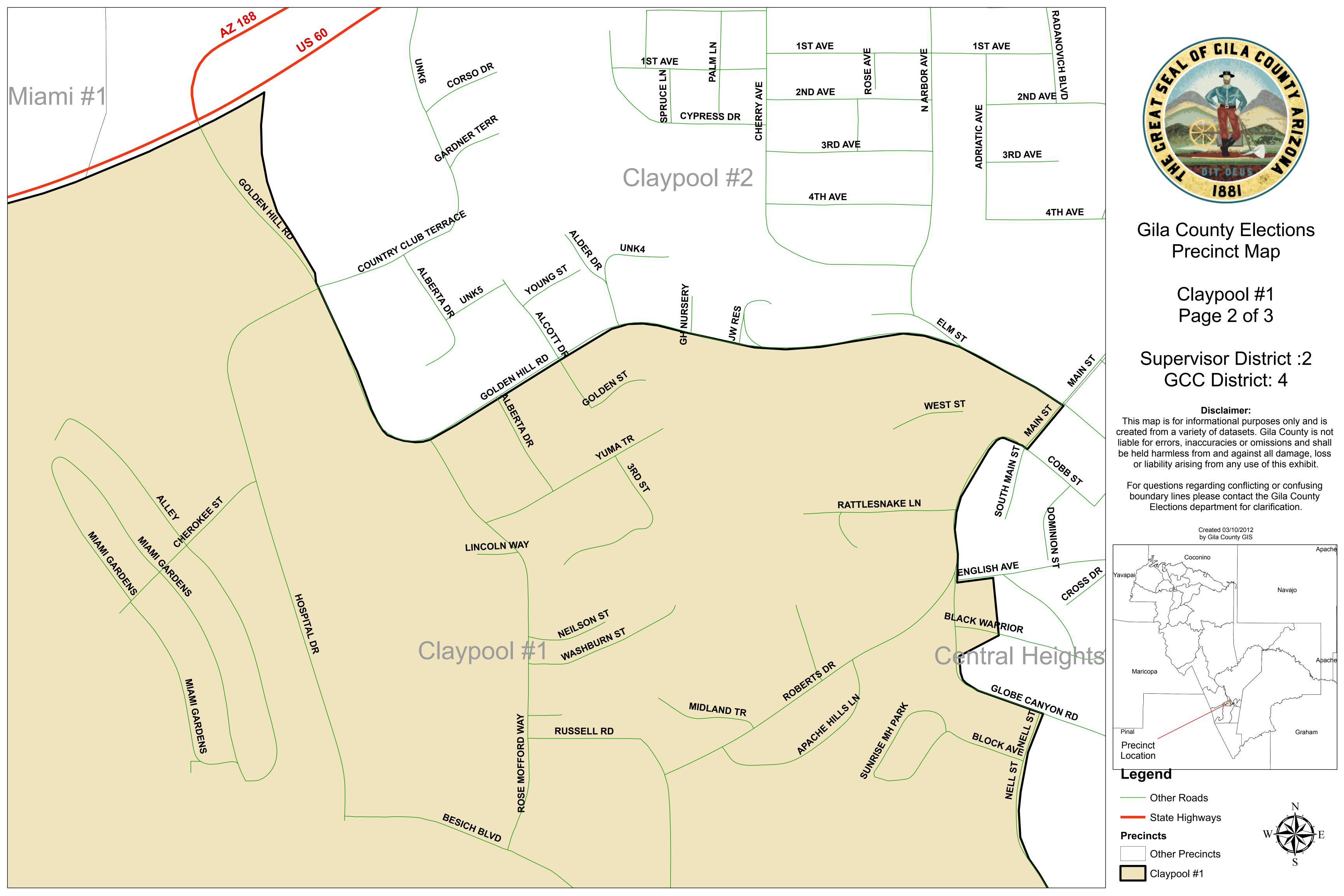
Canyon Day

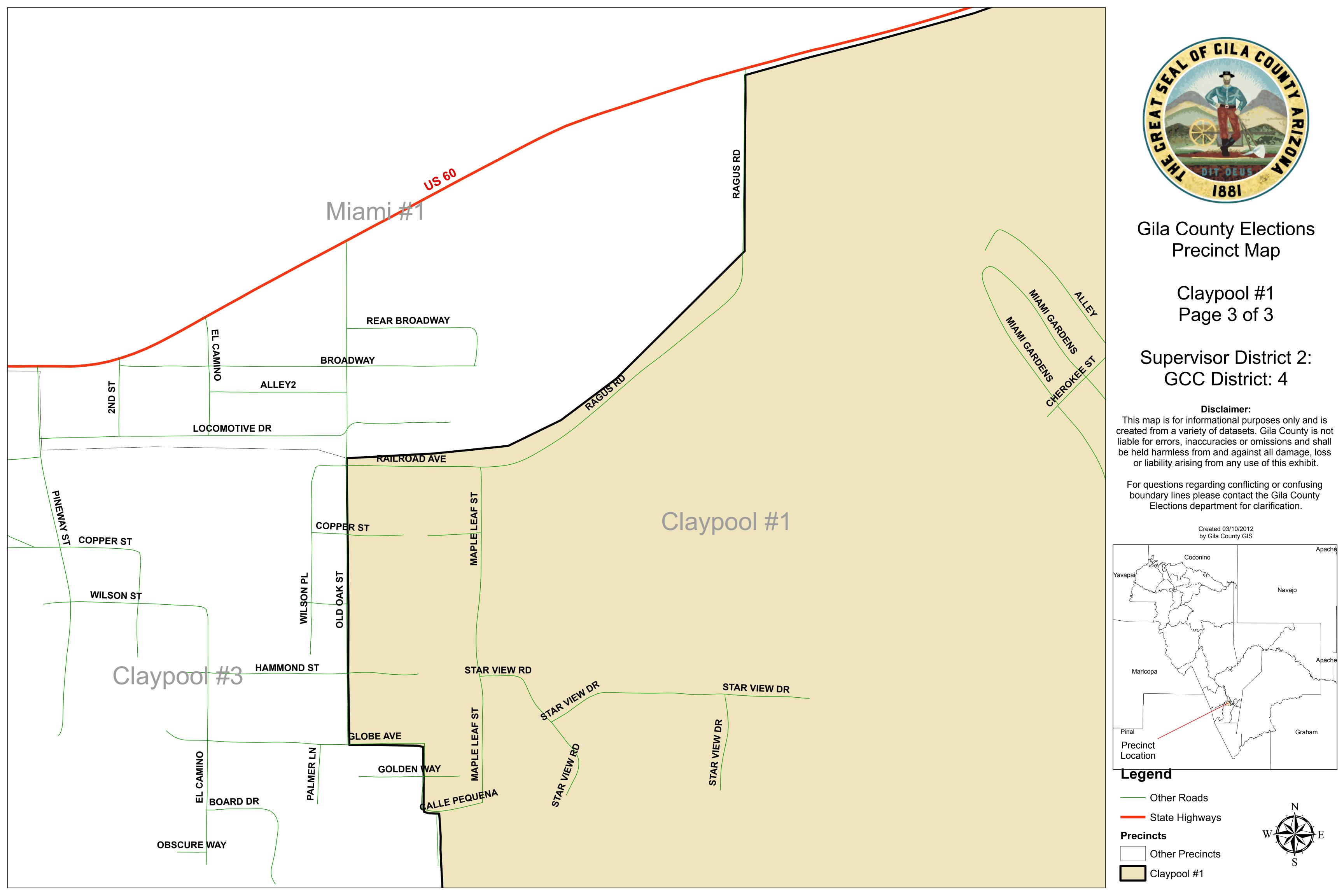


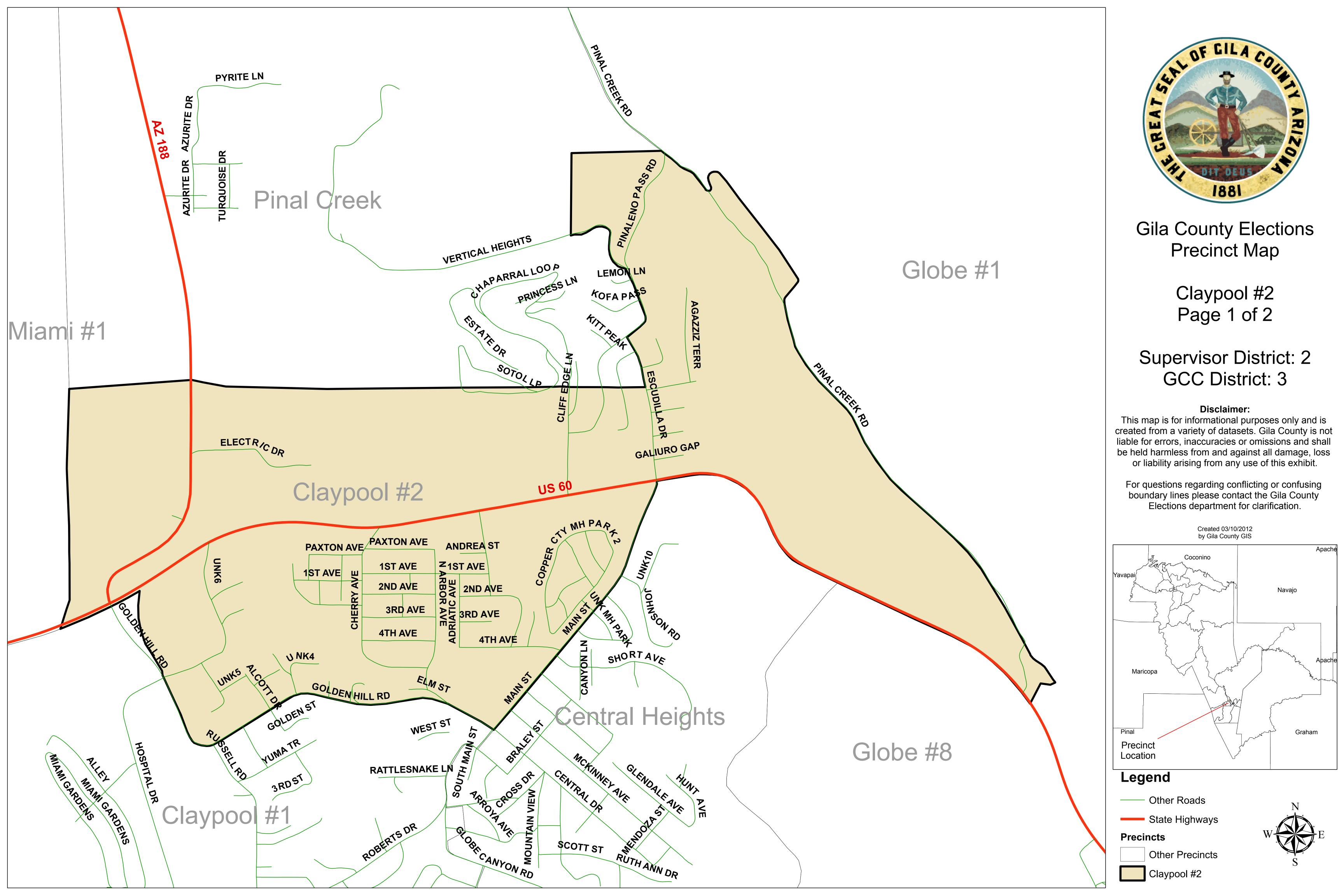


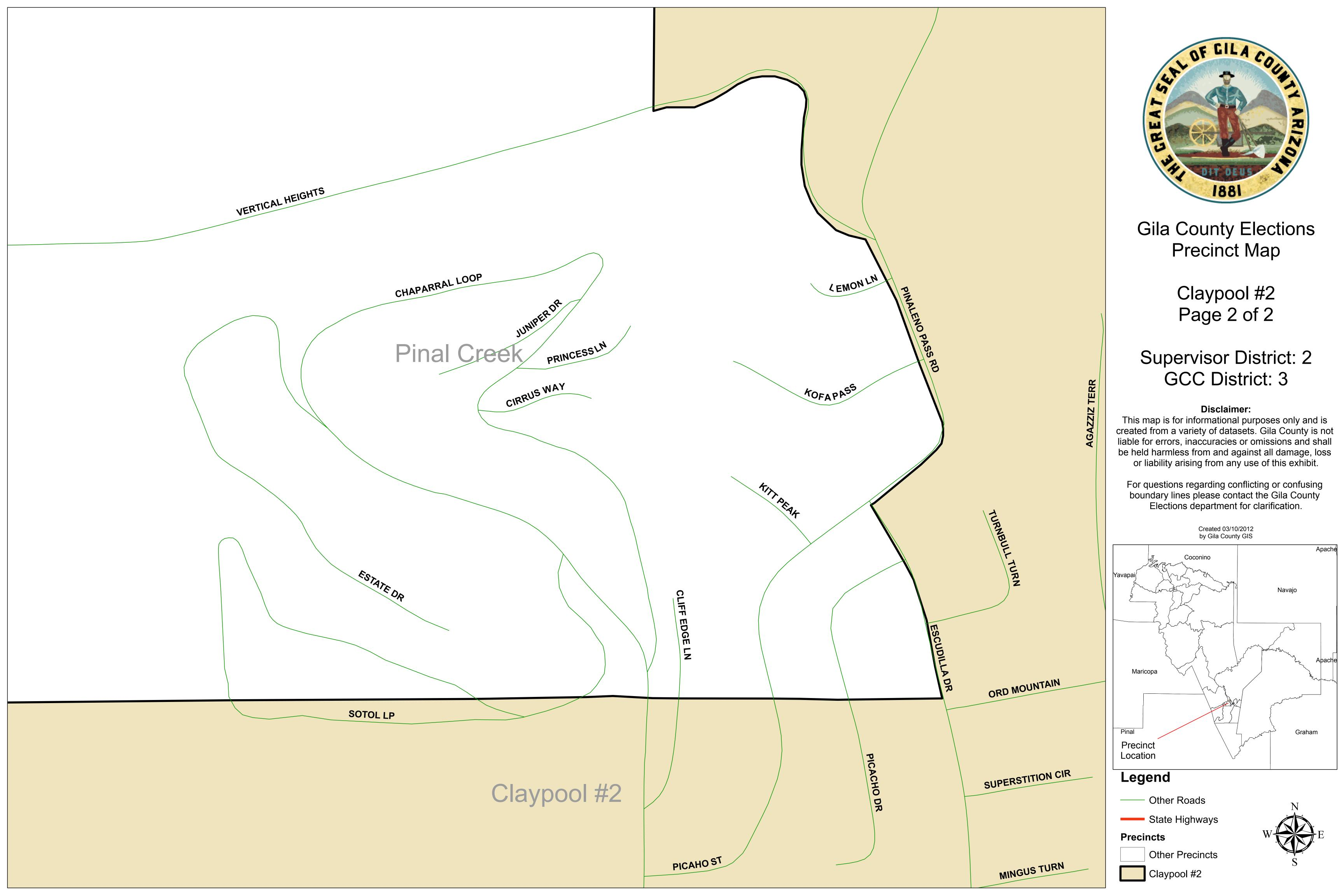


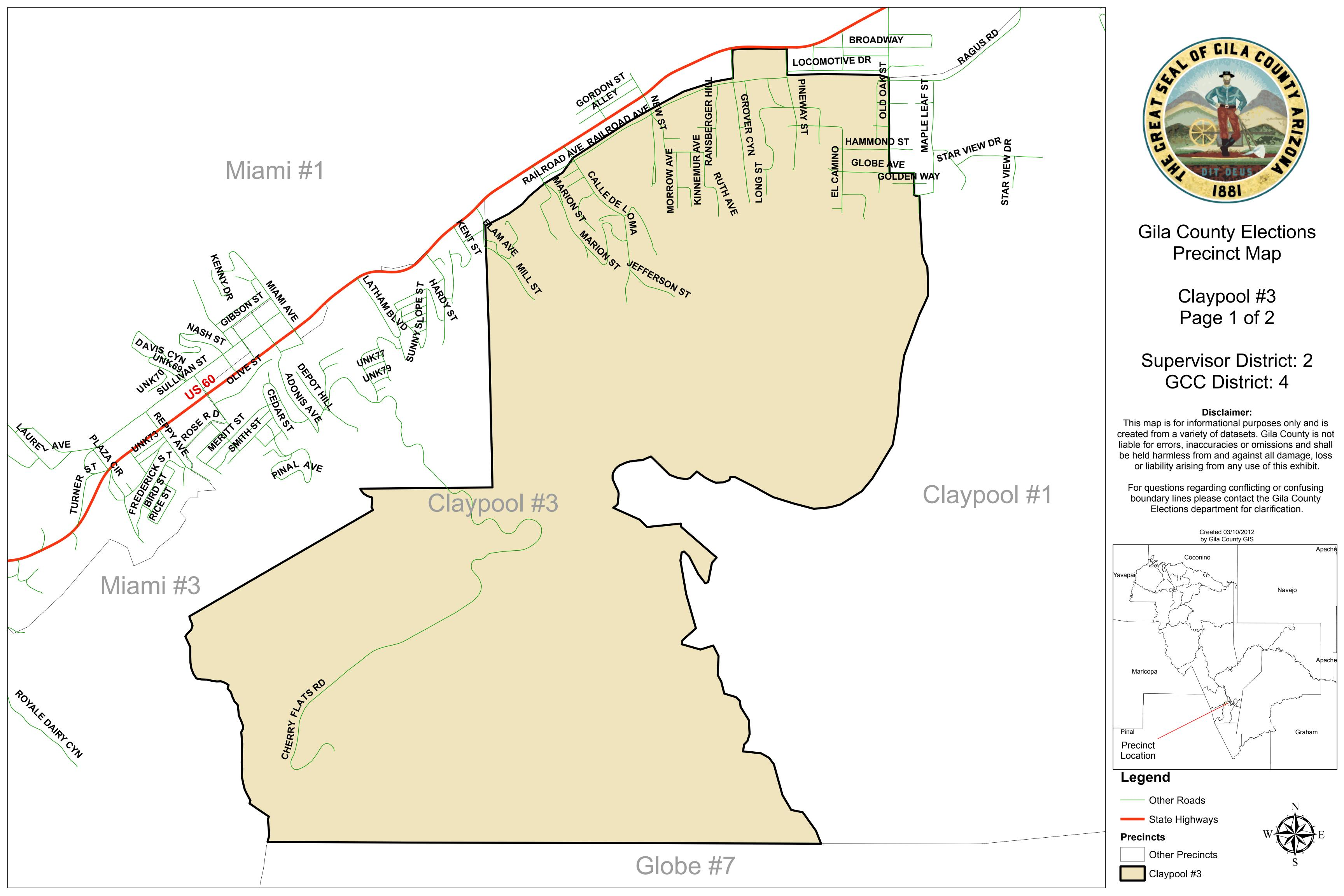


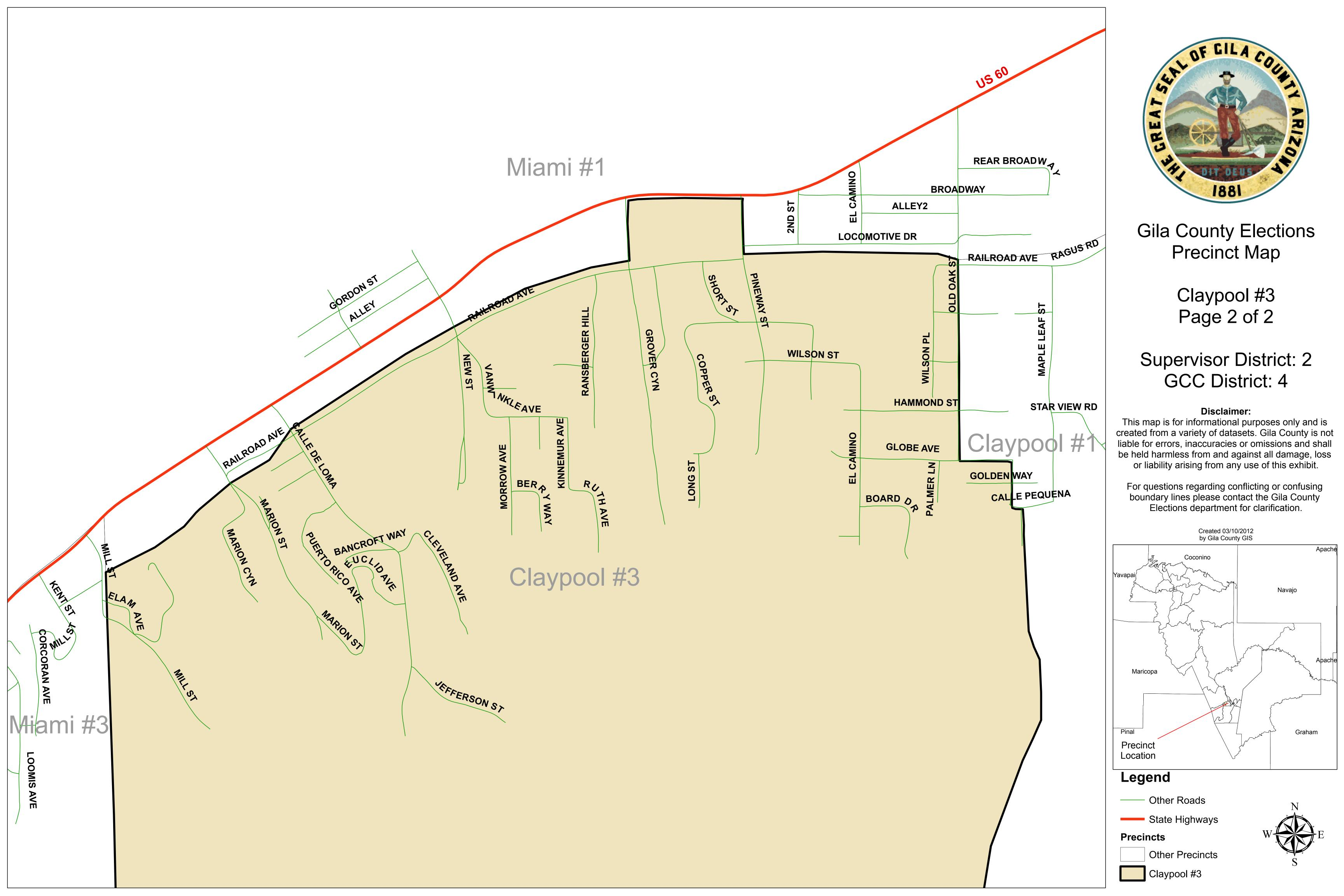
















Gila County Elections Precinct Map

> Copper Basin Page 1 of 1

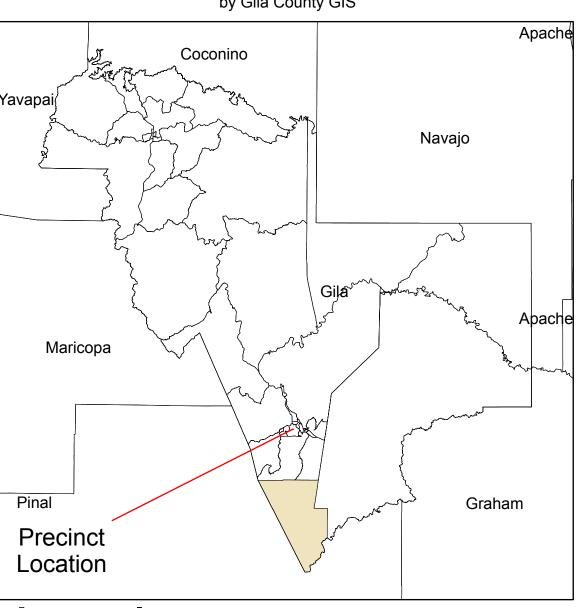
Supervisor District: 3 GCC District: 4

Disclaimer:

This map is for informational purposes only and is created from a variety of datasets. Gila County is not liable for errors, inaccuracies or omissions and shall be held harmless from and against all damage, loss or liability arising from any use of this exhibit.

For questions regarding conflicting or confusing boundary lines please contact the Gila County Elections department for clarification.

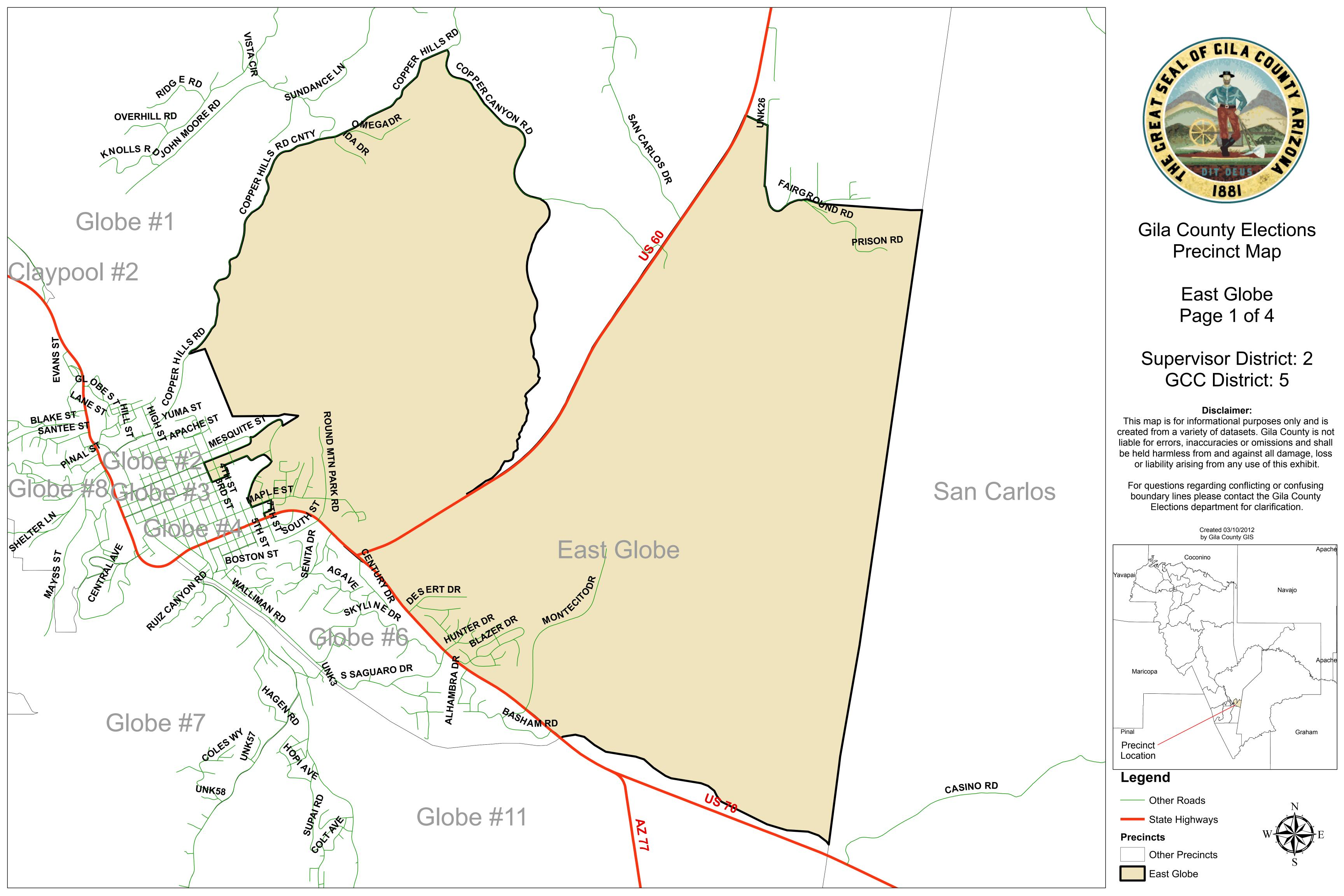
Created 03/10/2012 by Gila County GIS

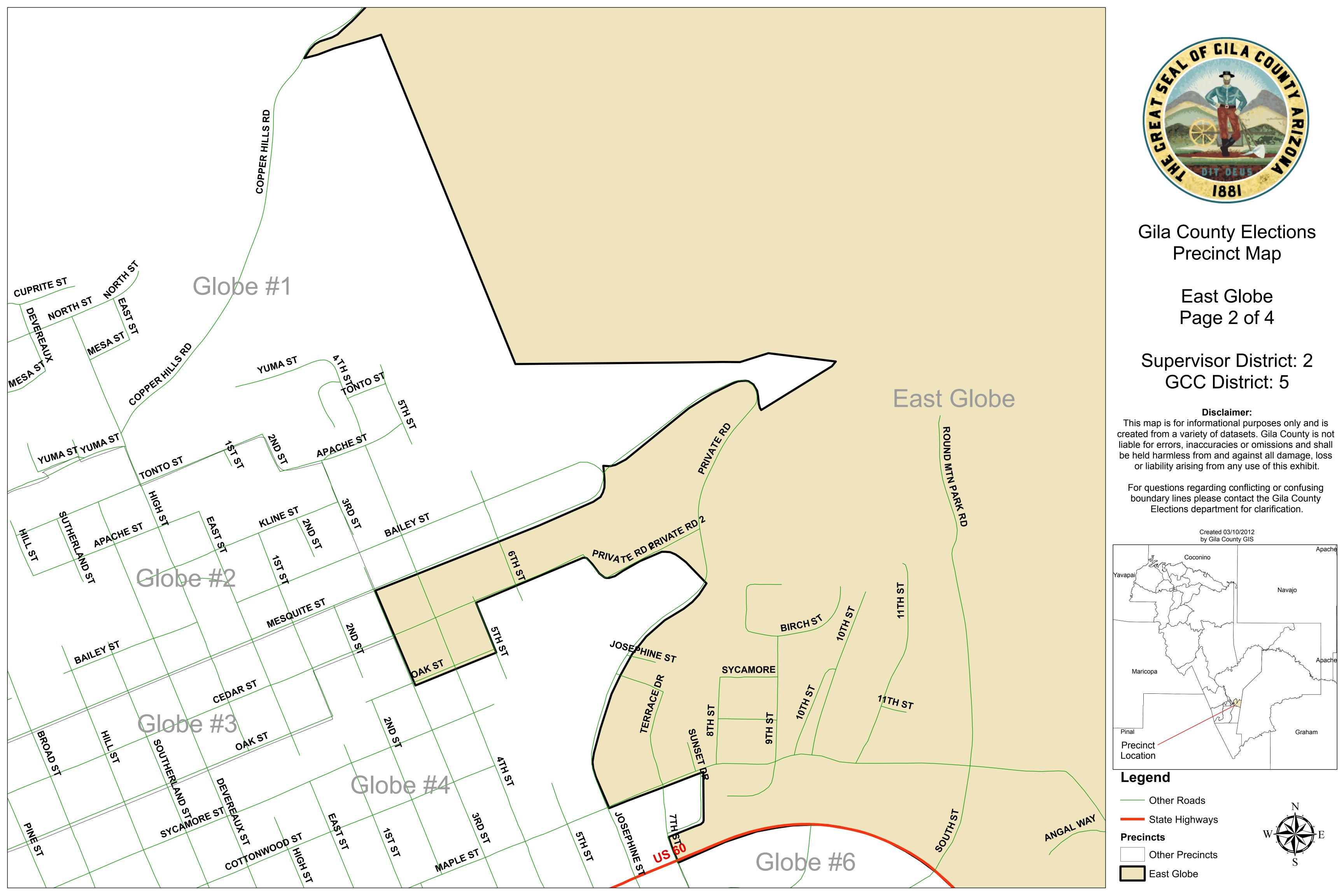


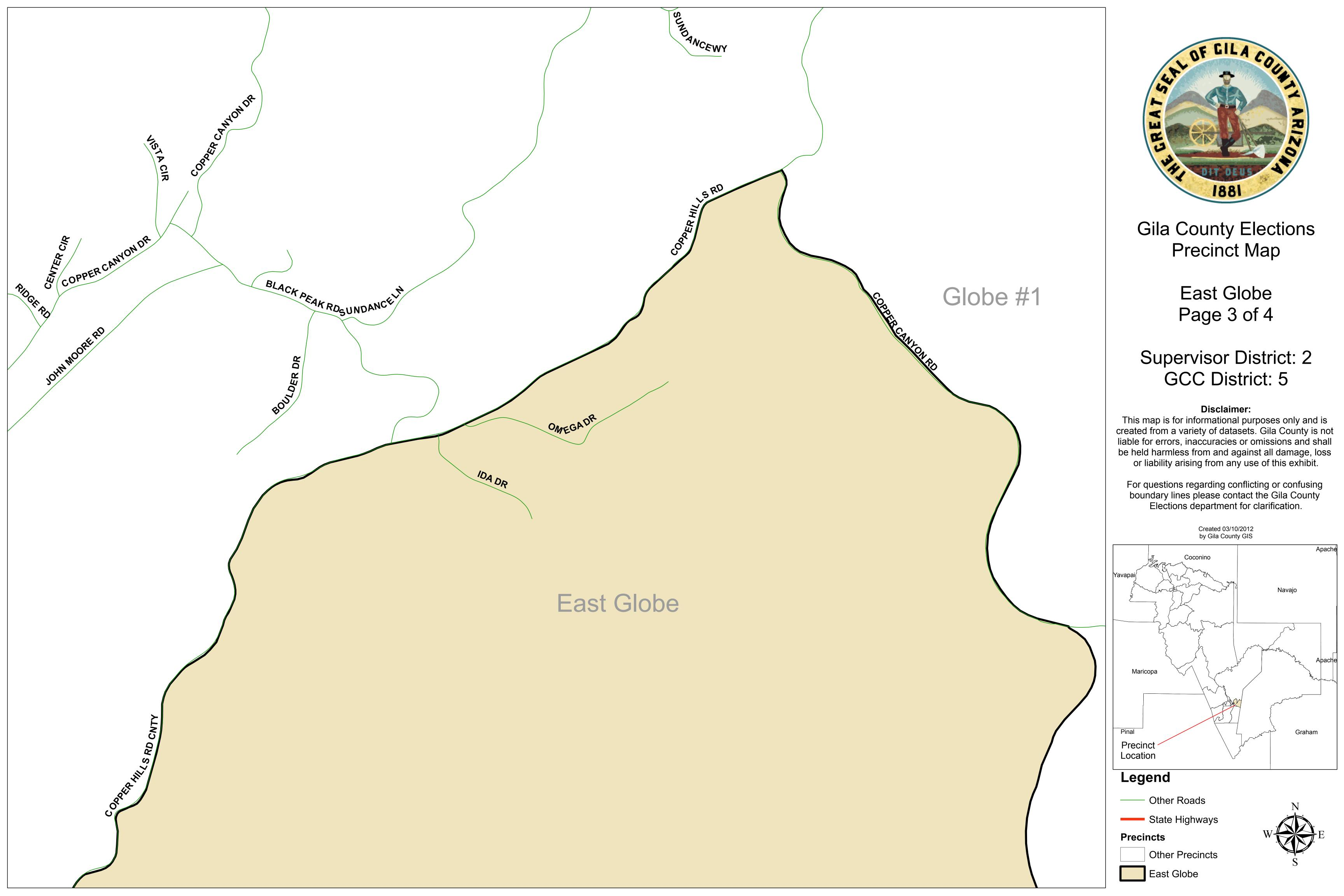
State Highways

Other Precincts



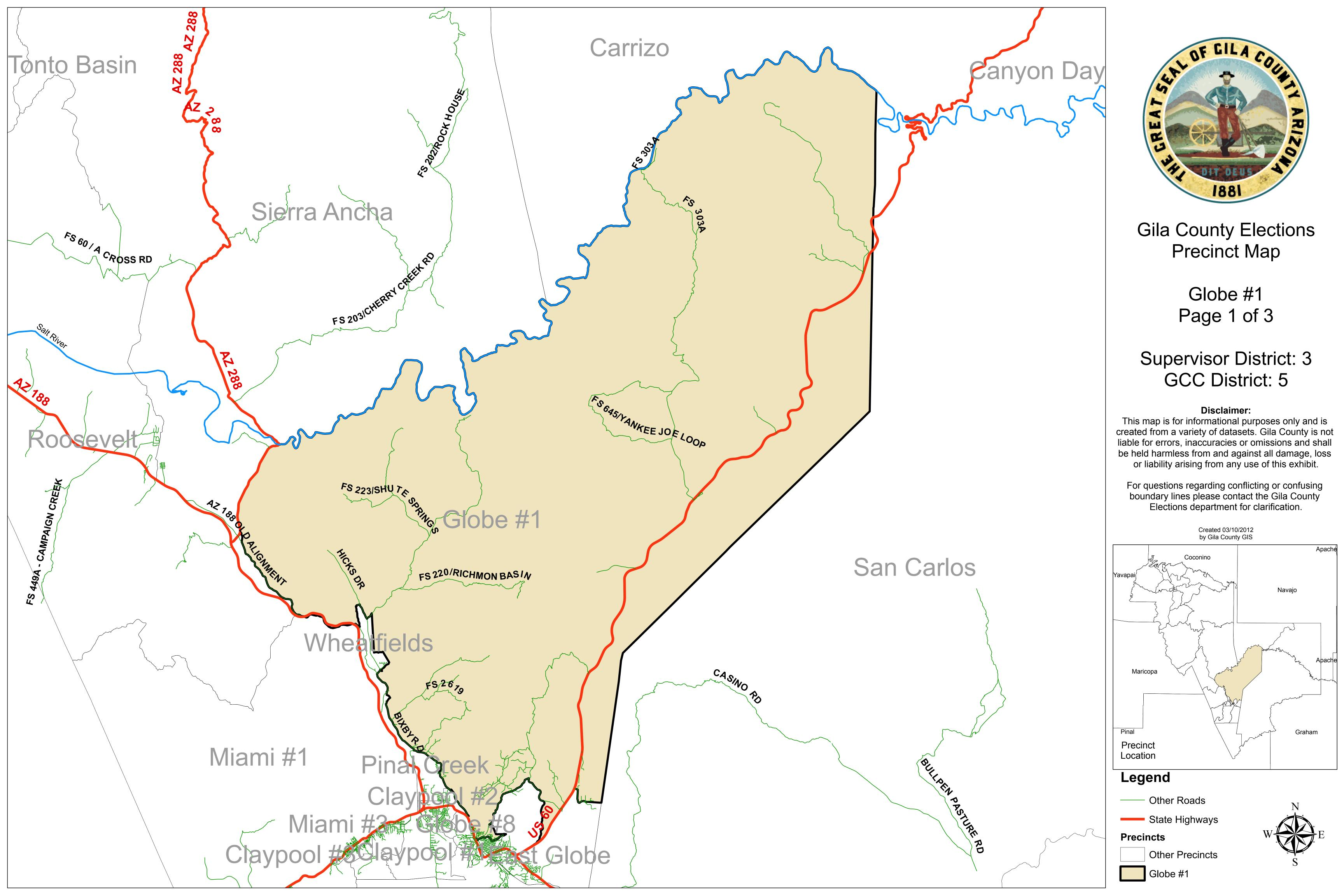


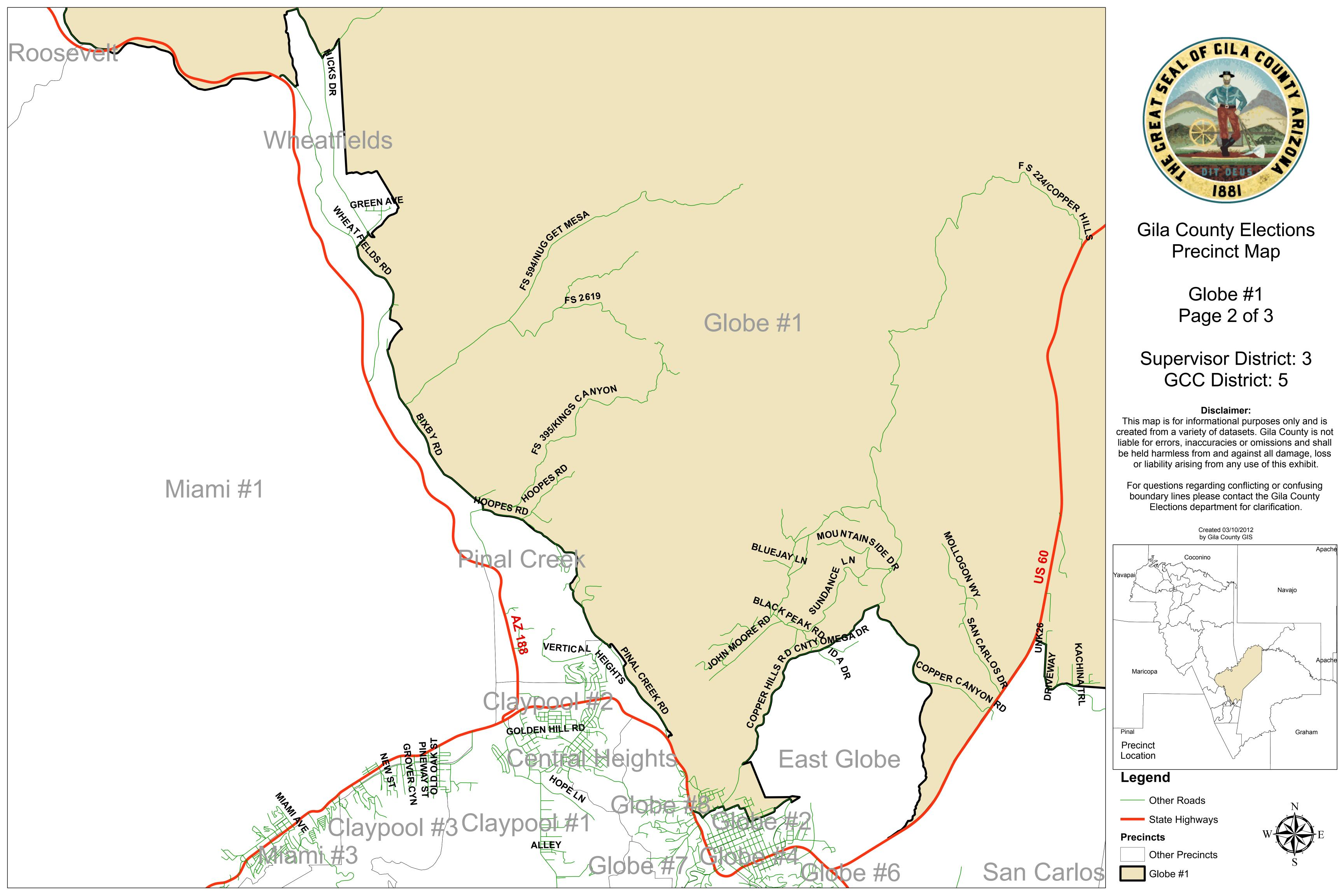


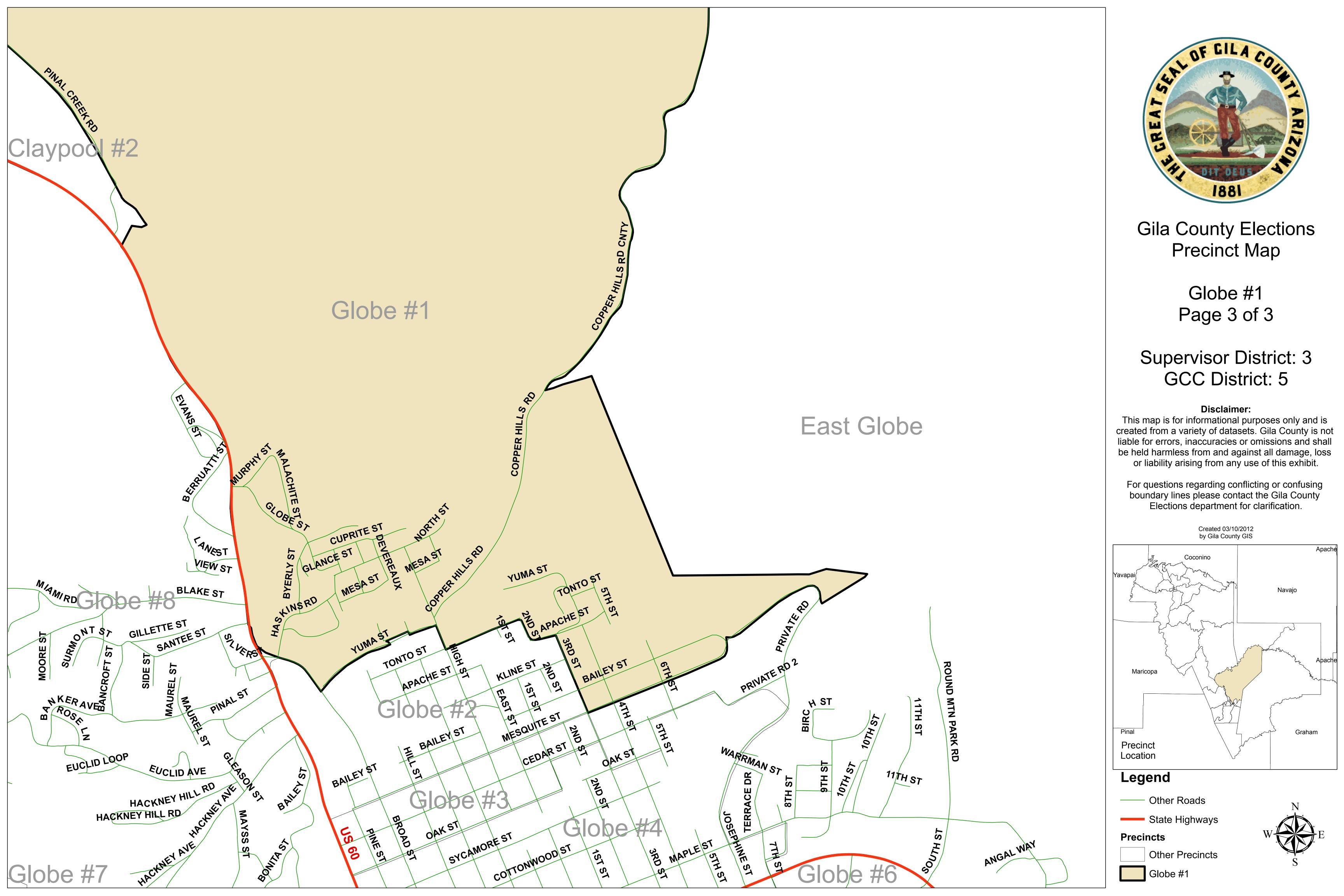


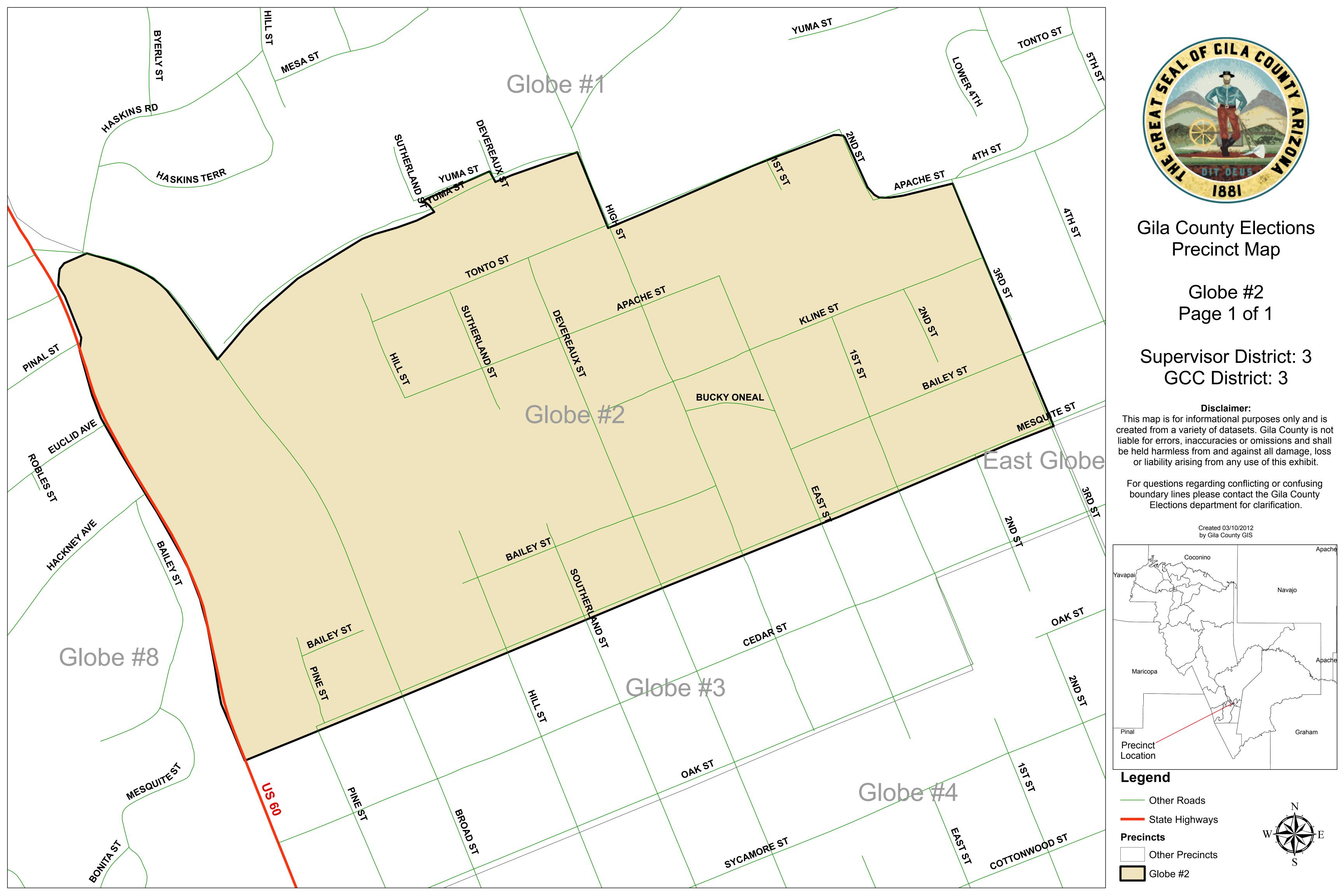


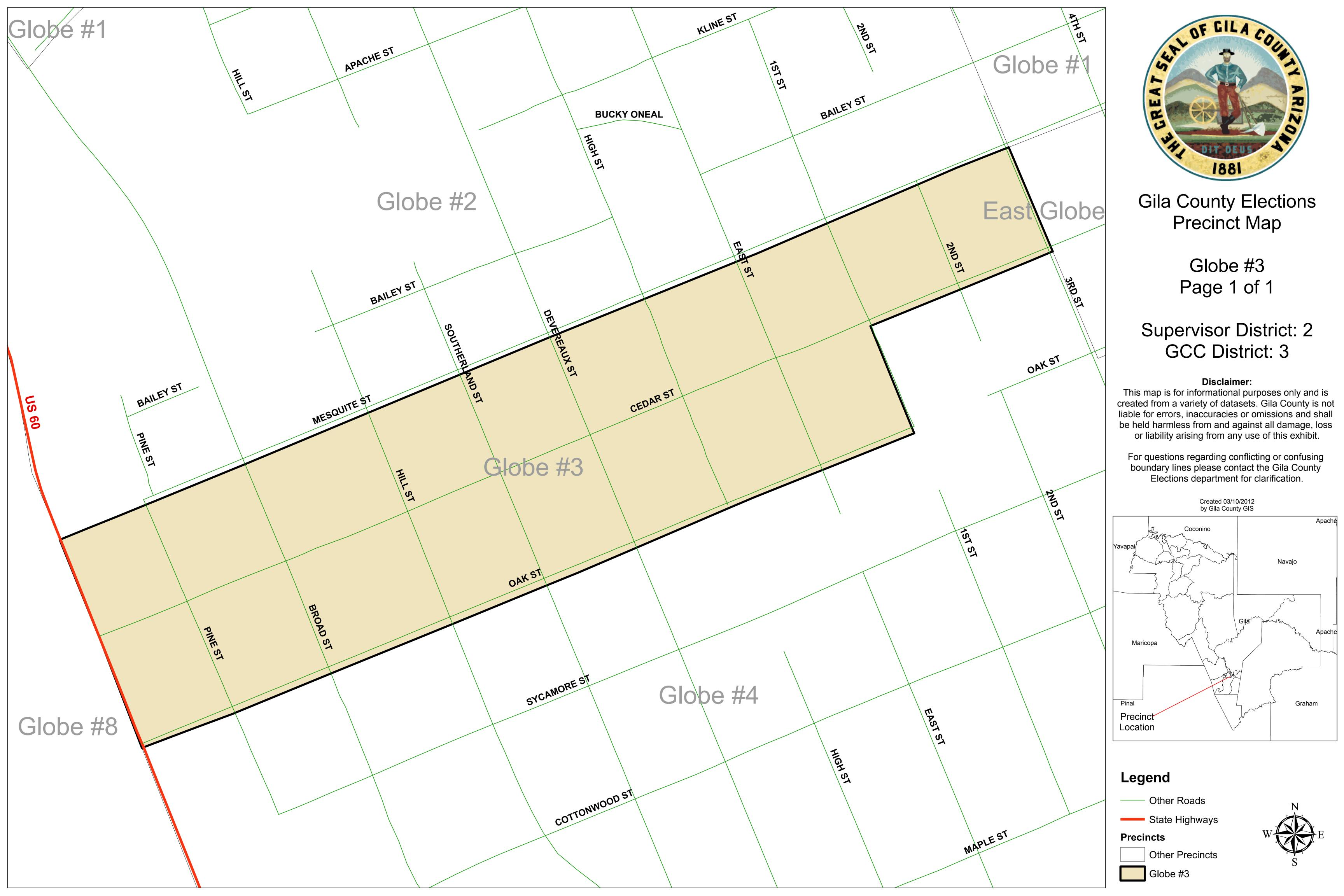




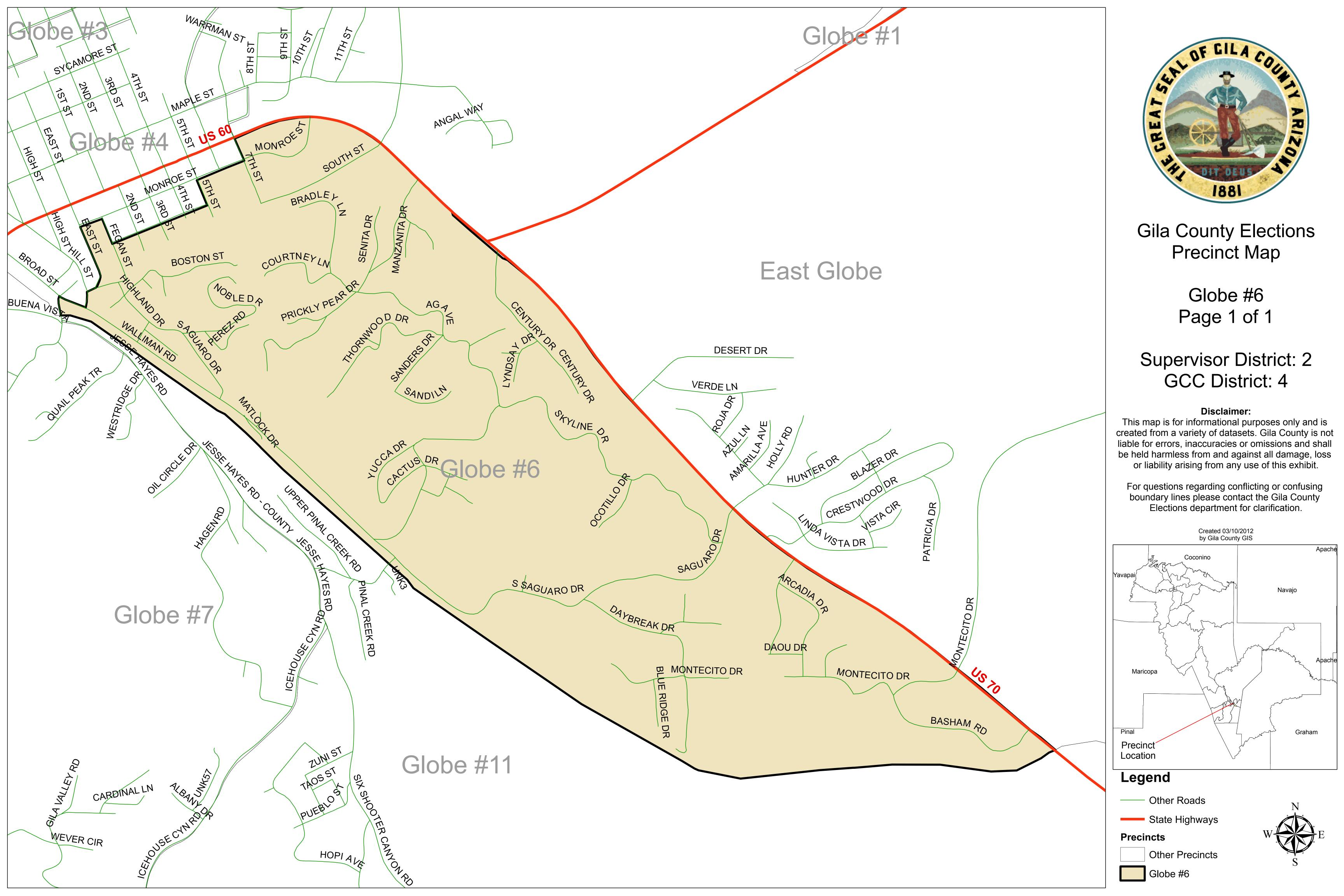


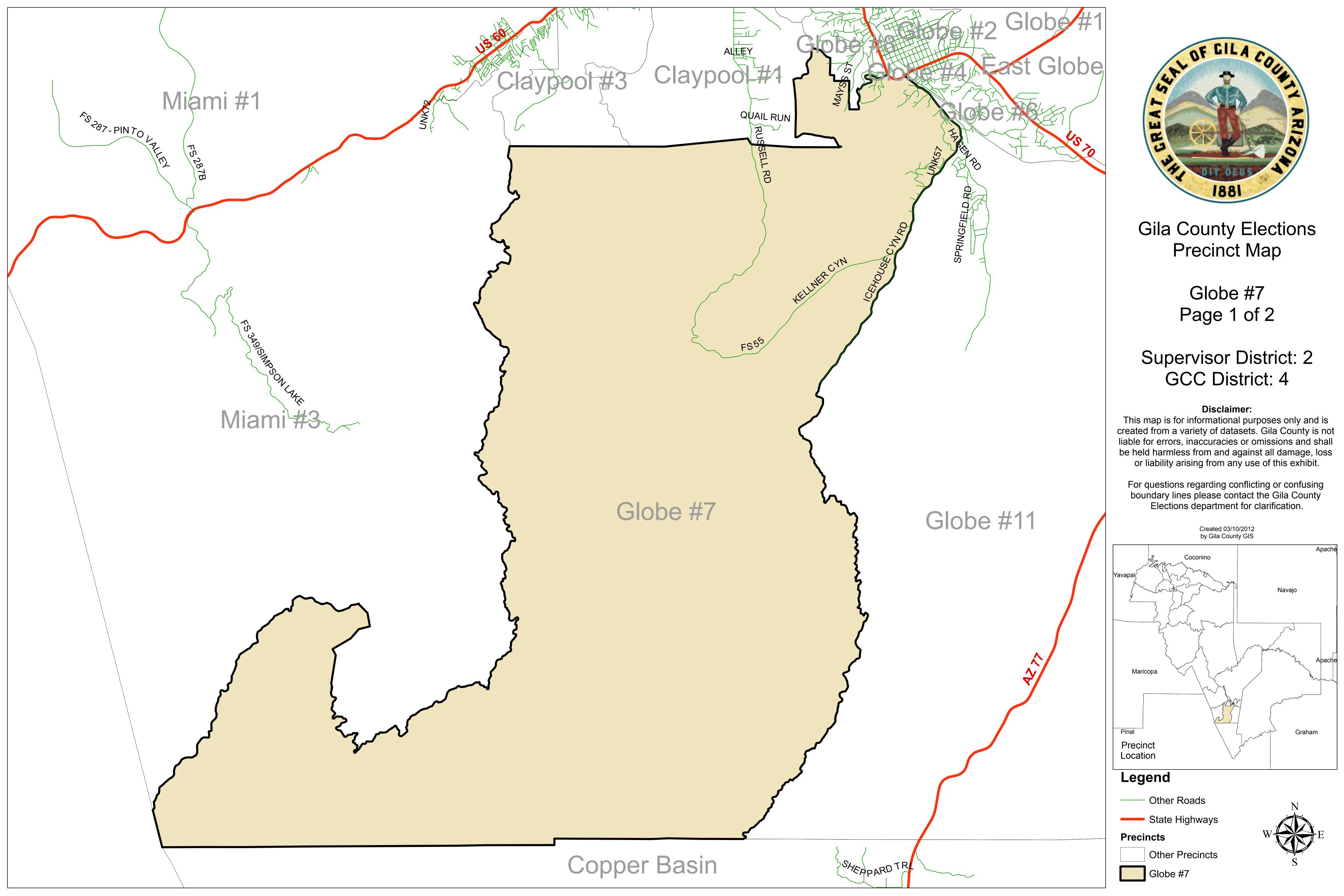


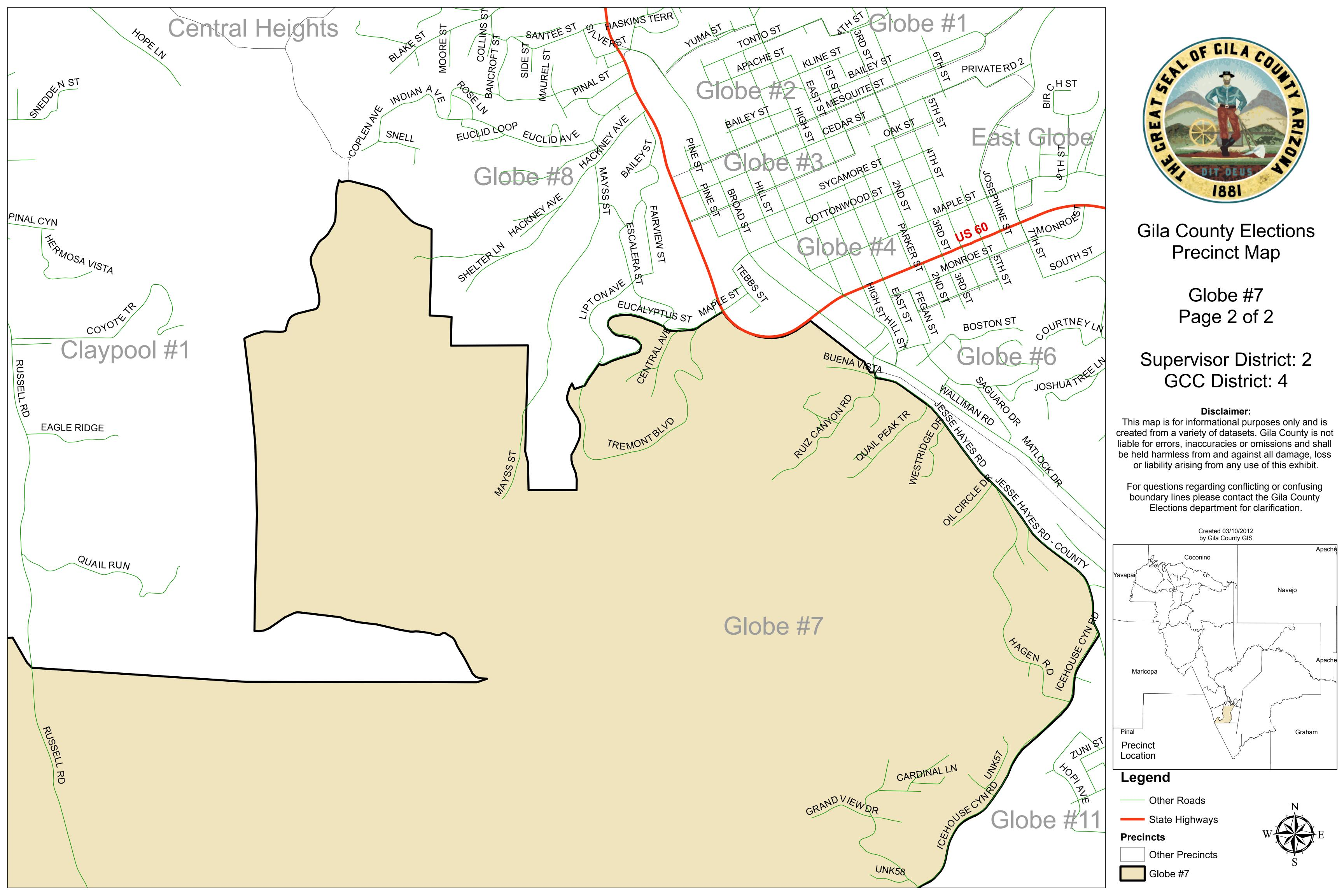


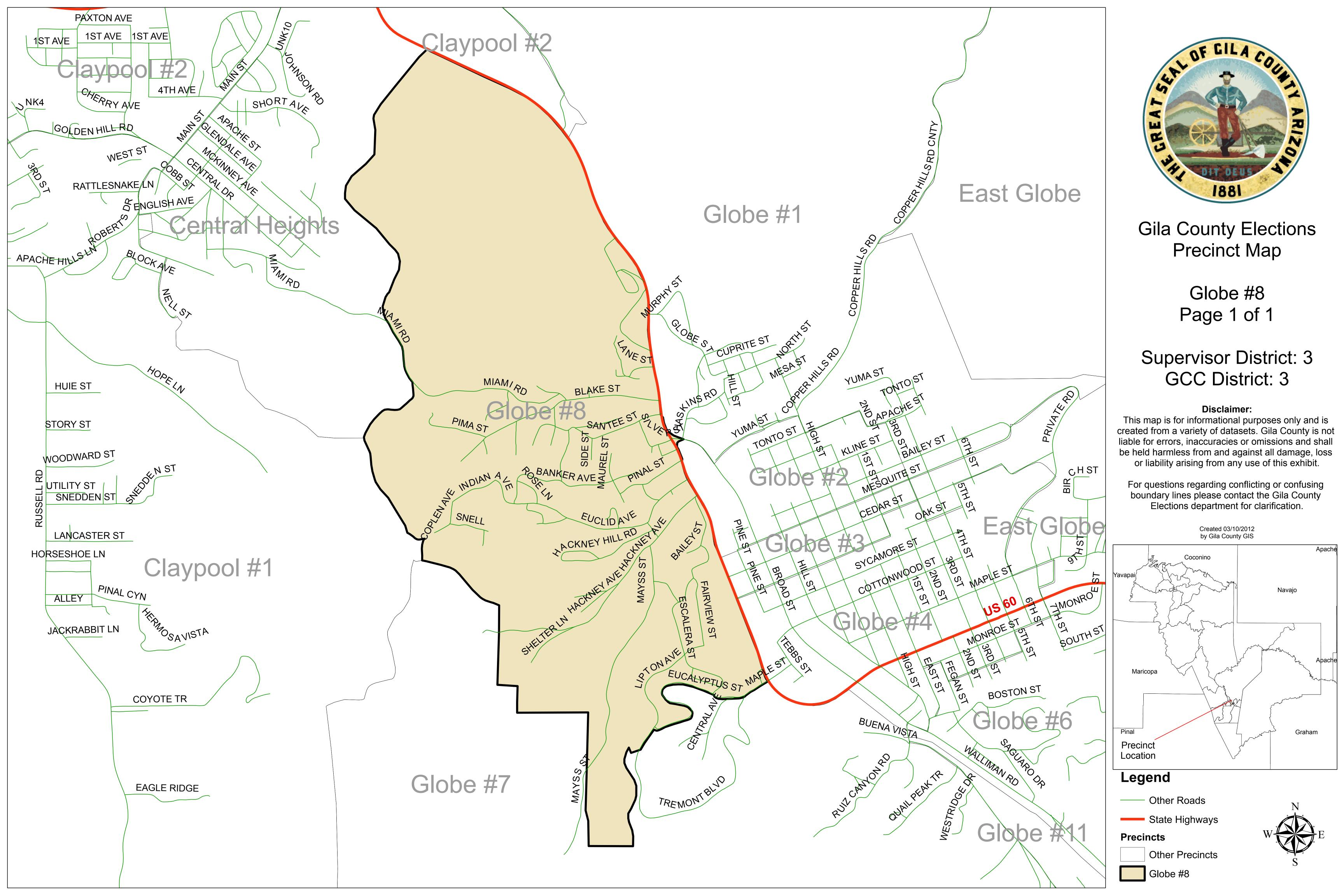


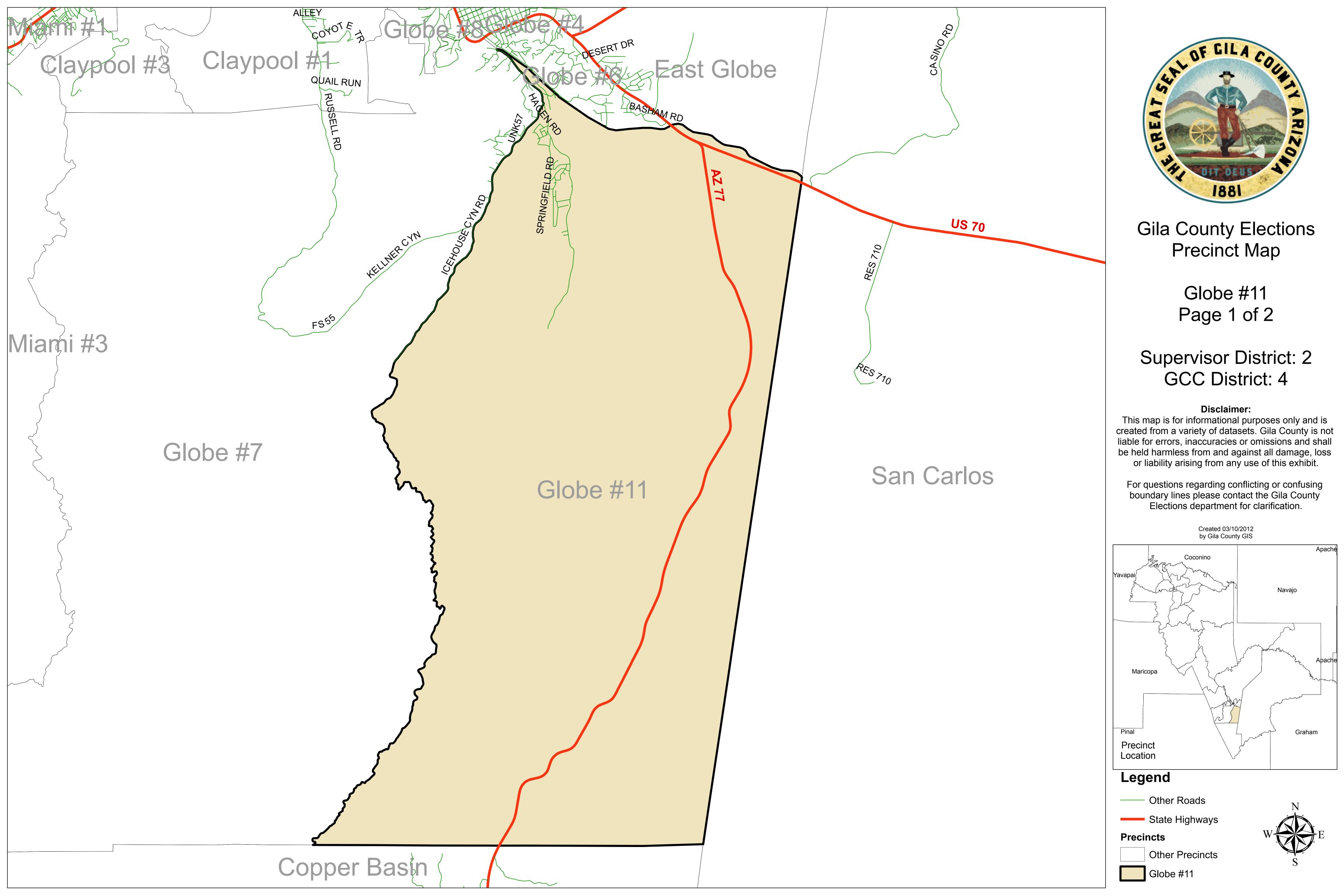


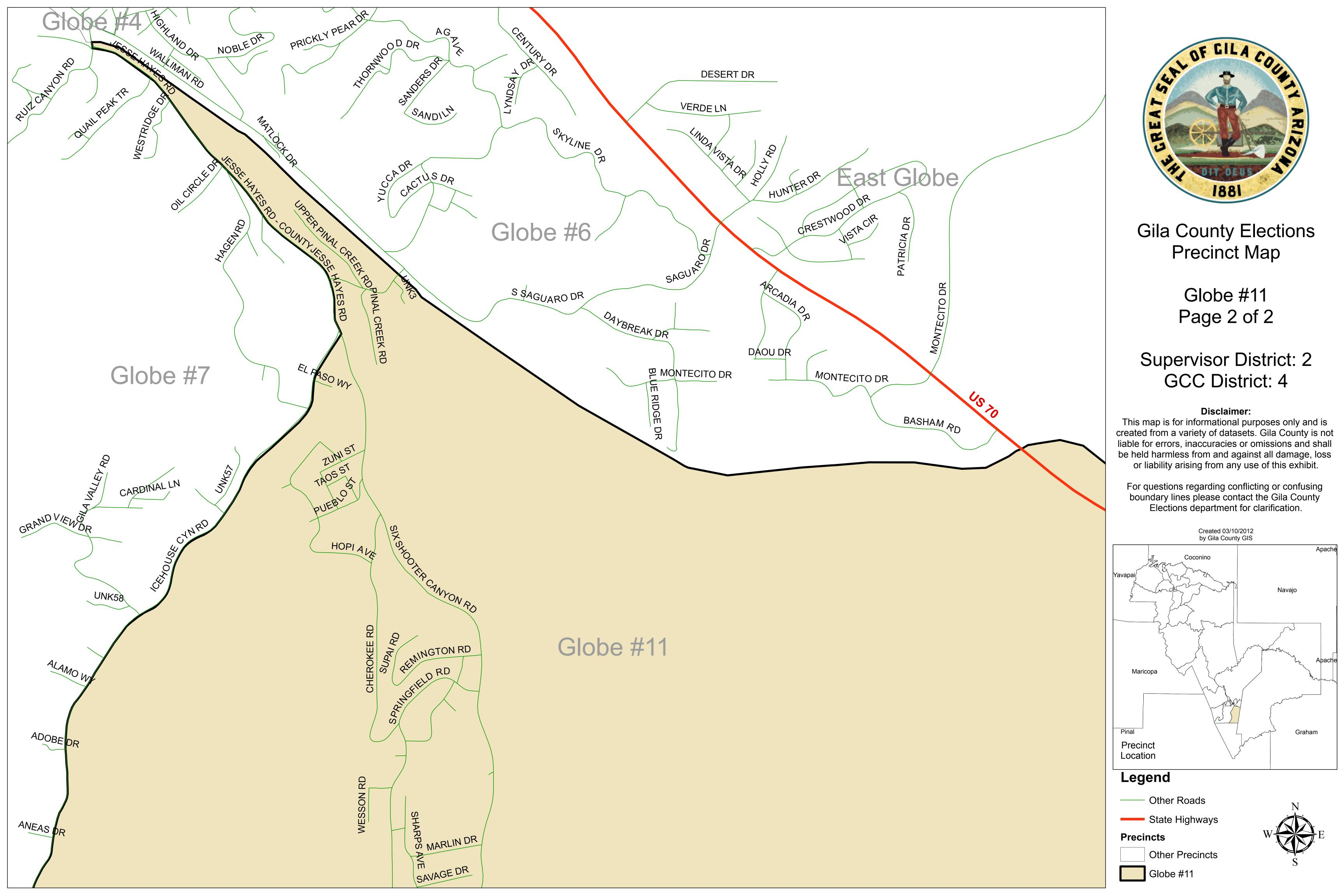




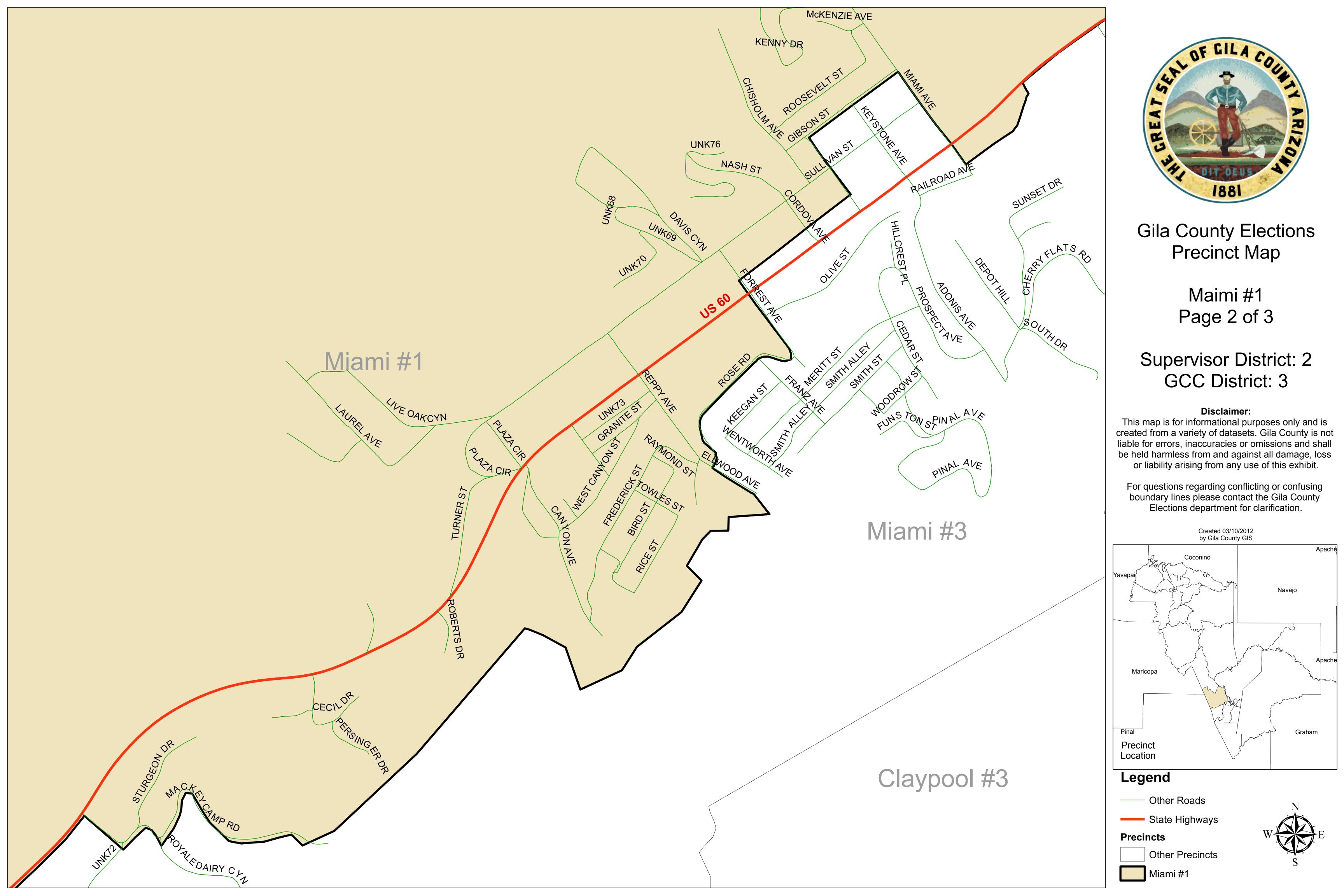


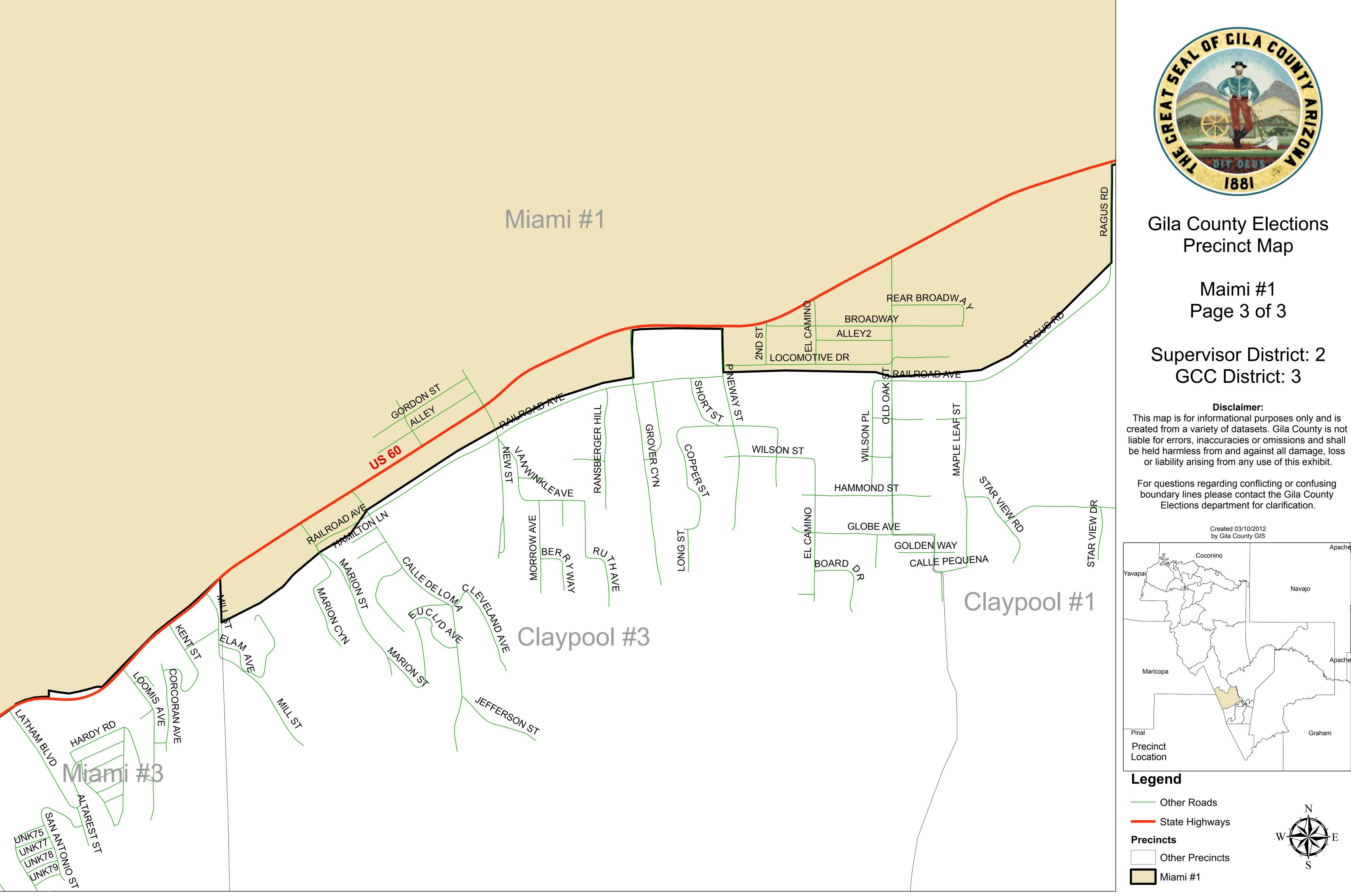


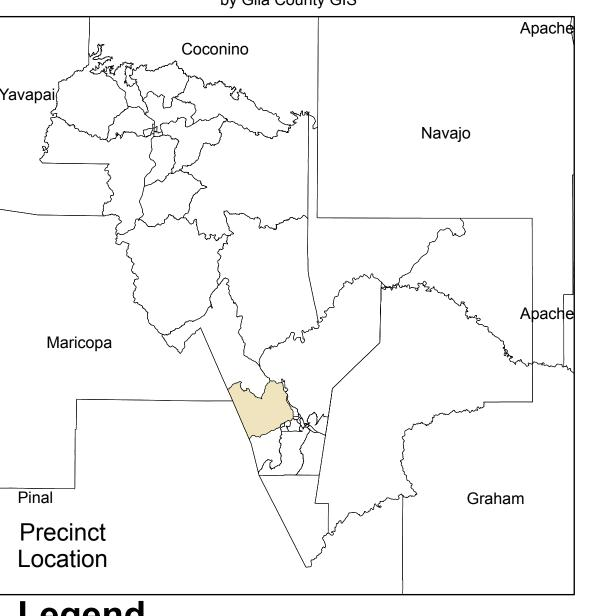


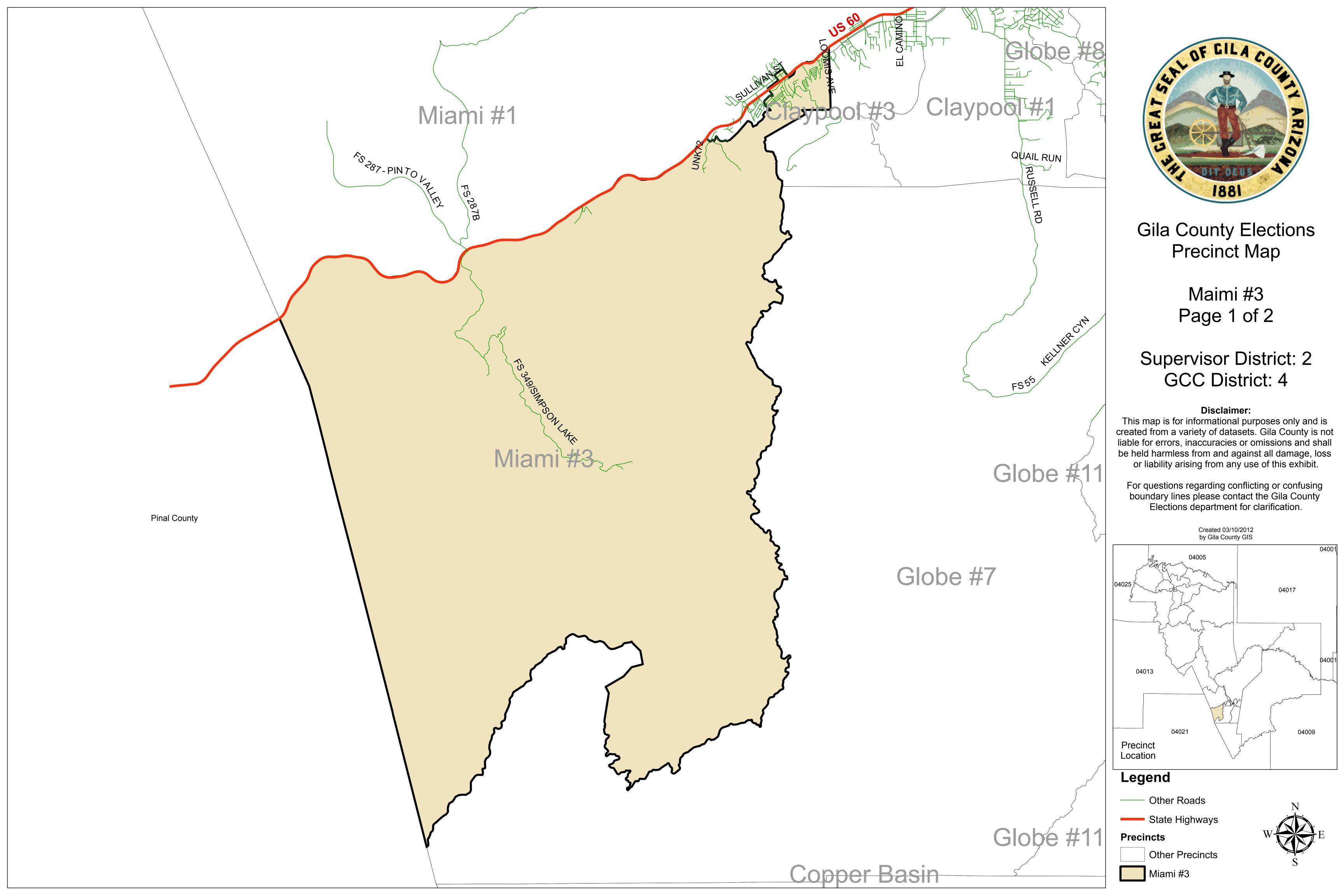


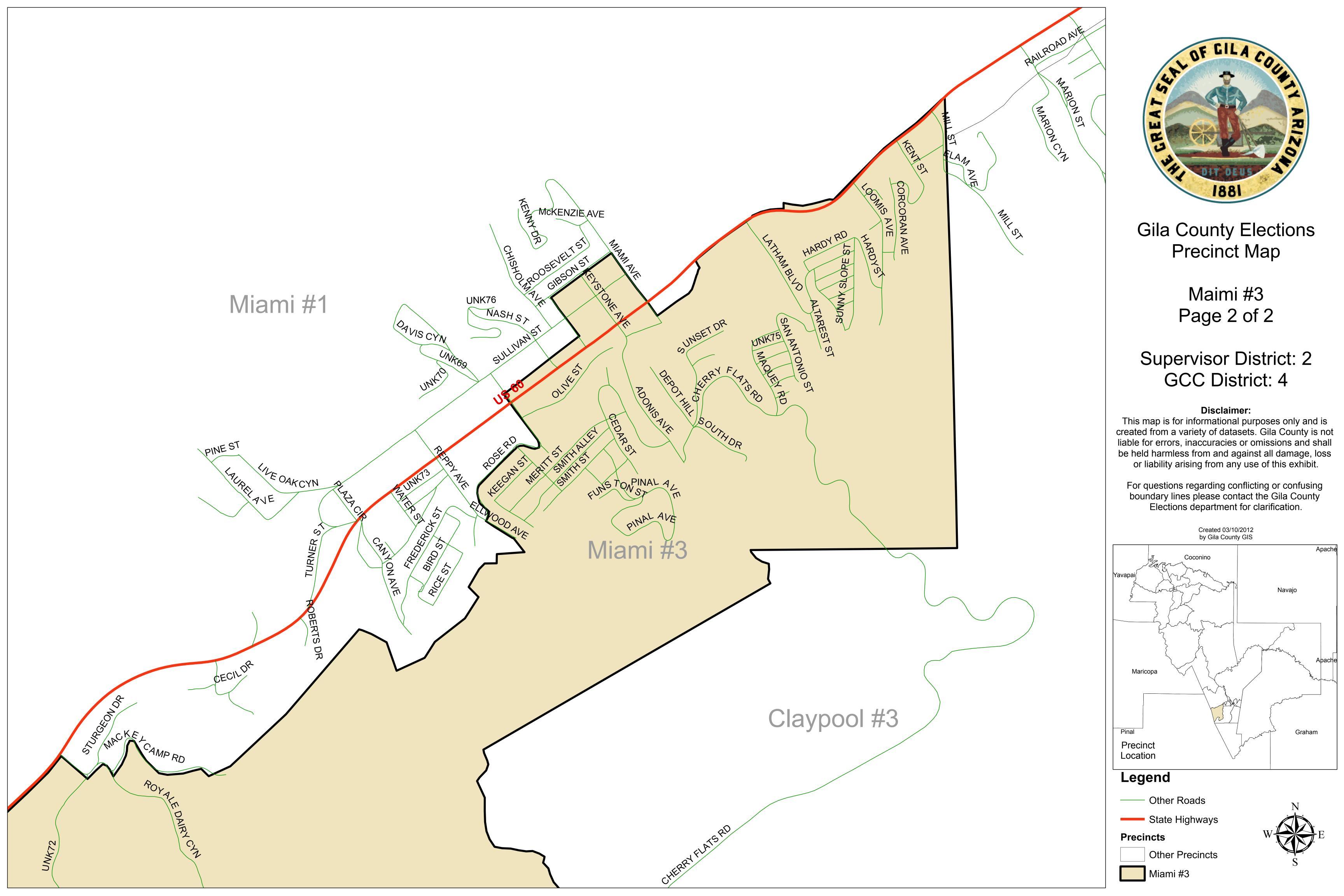


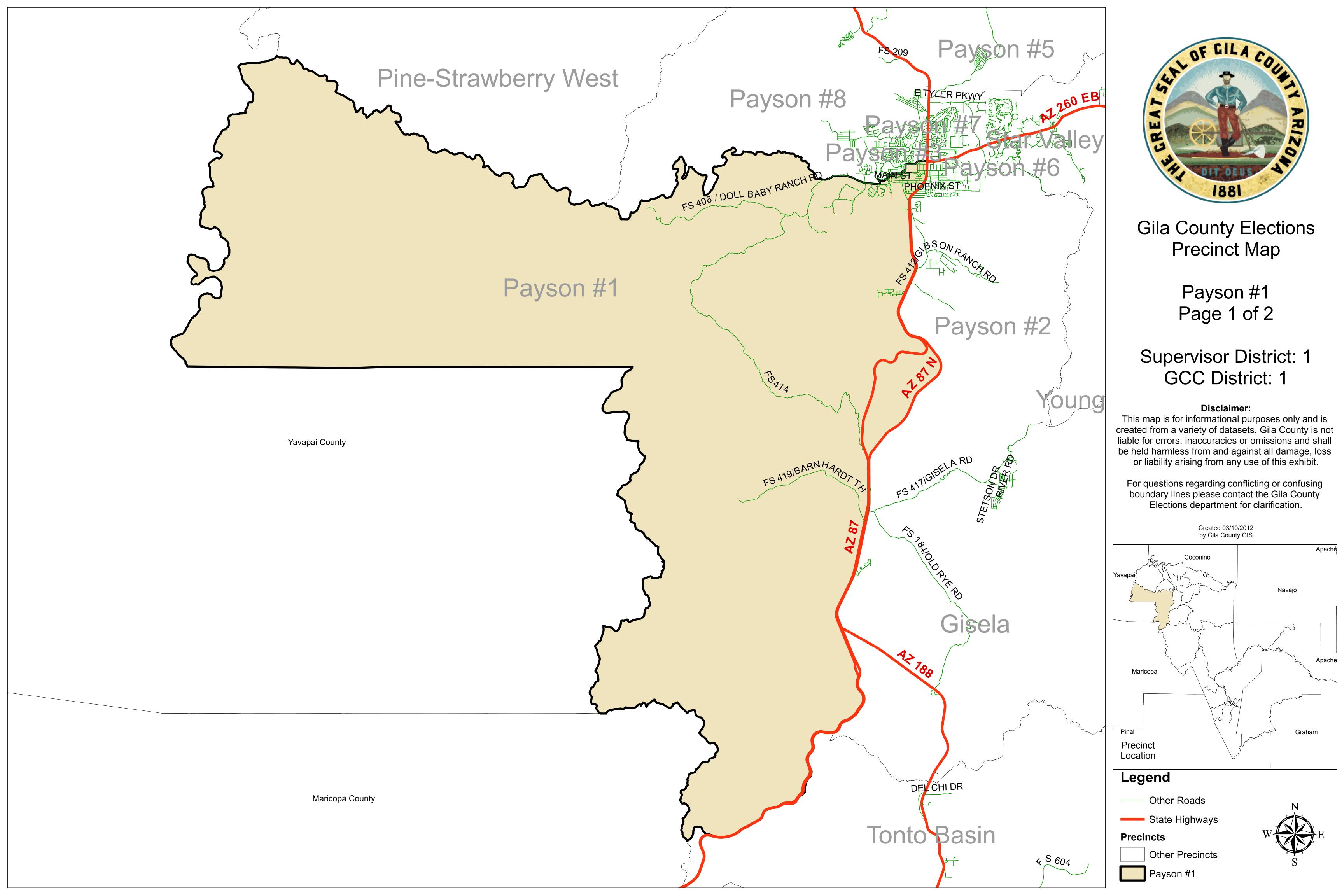


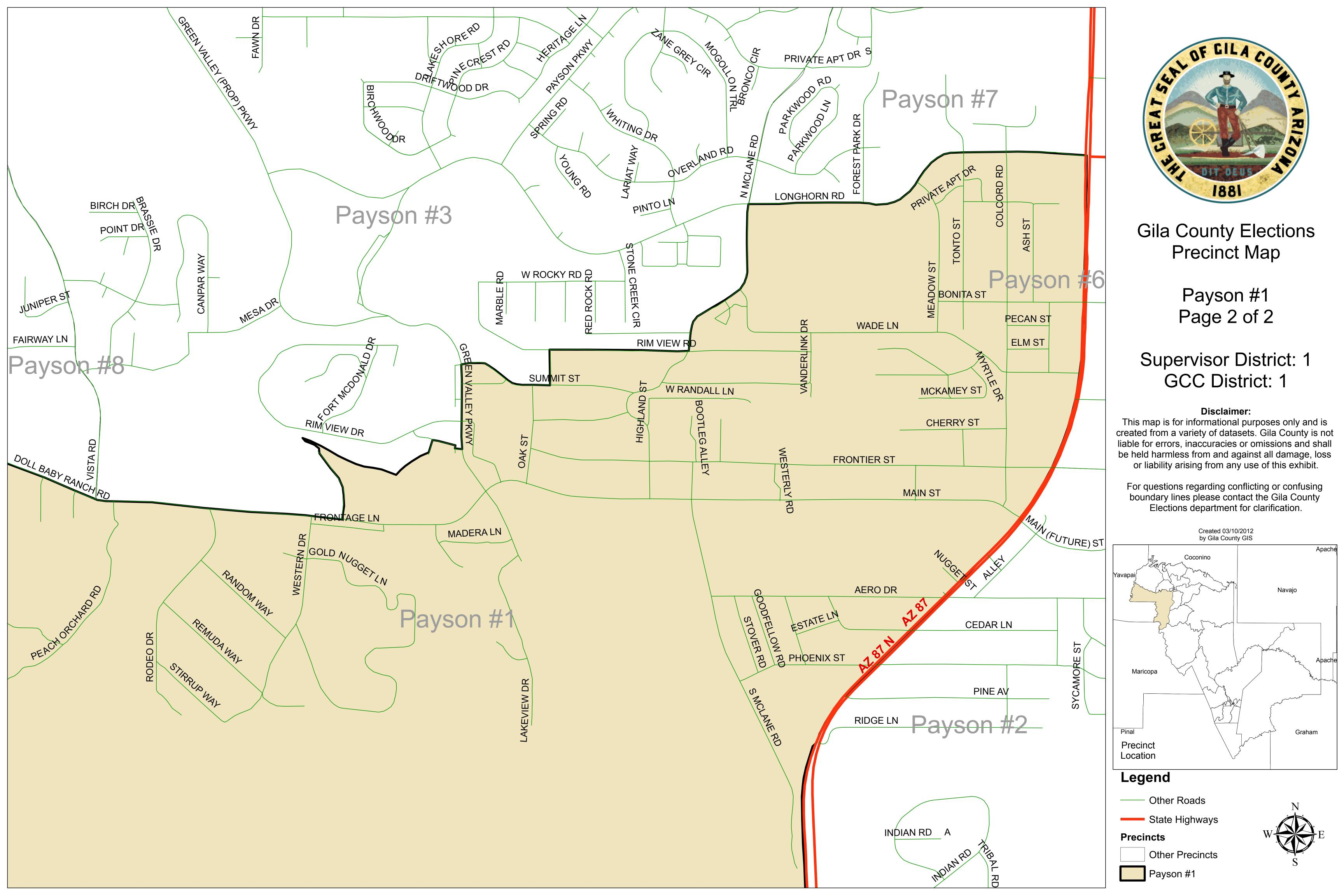


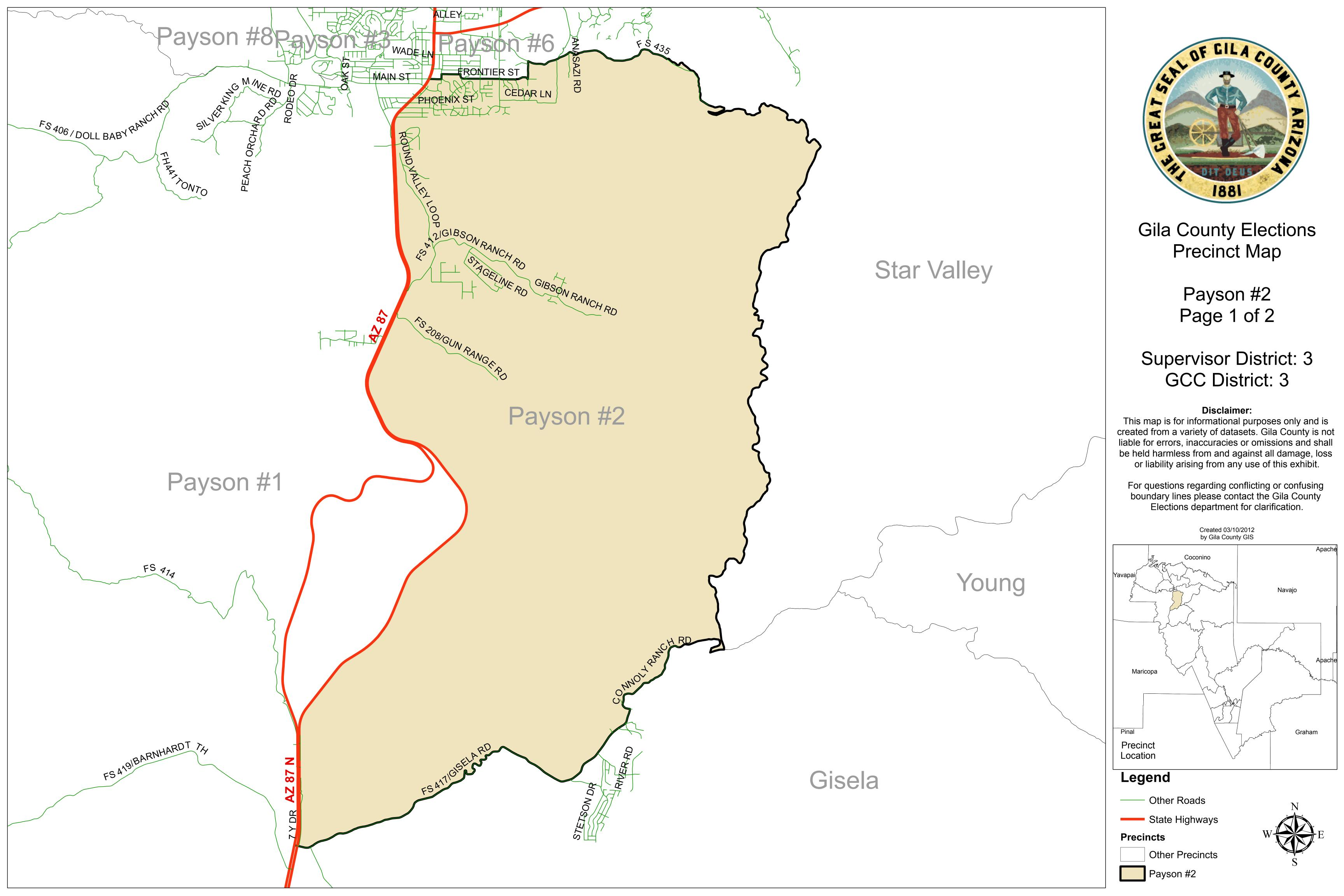


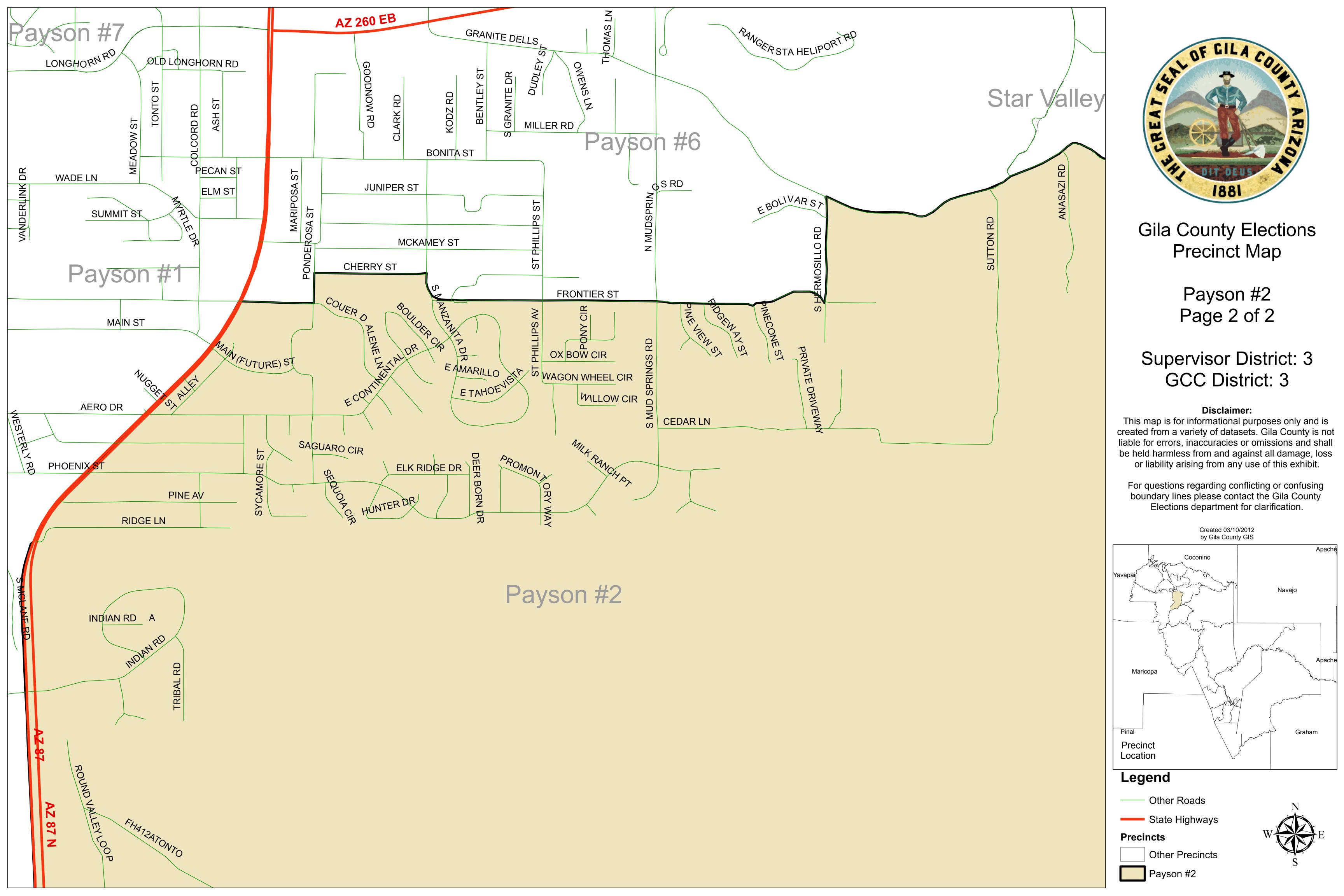


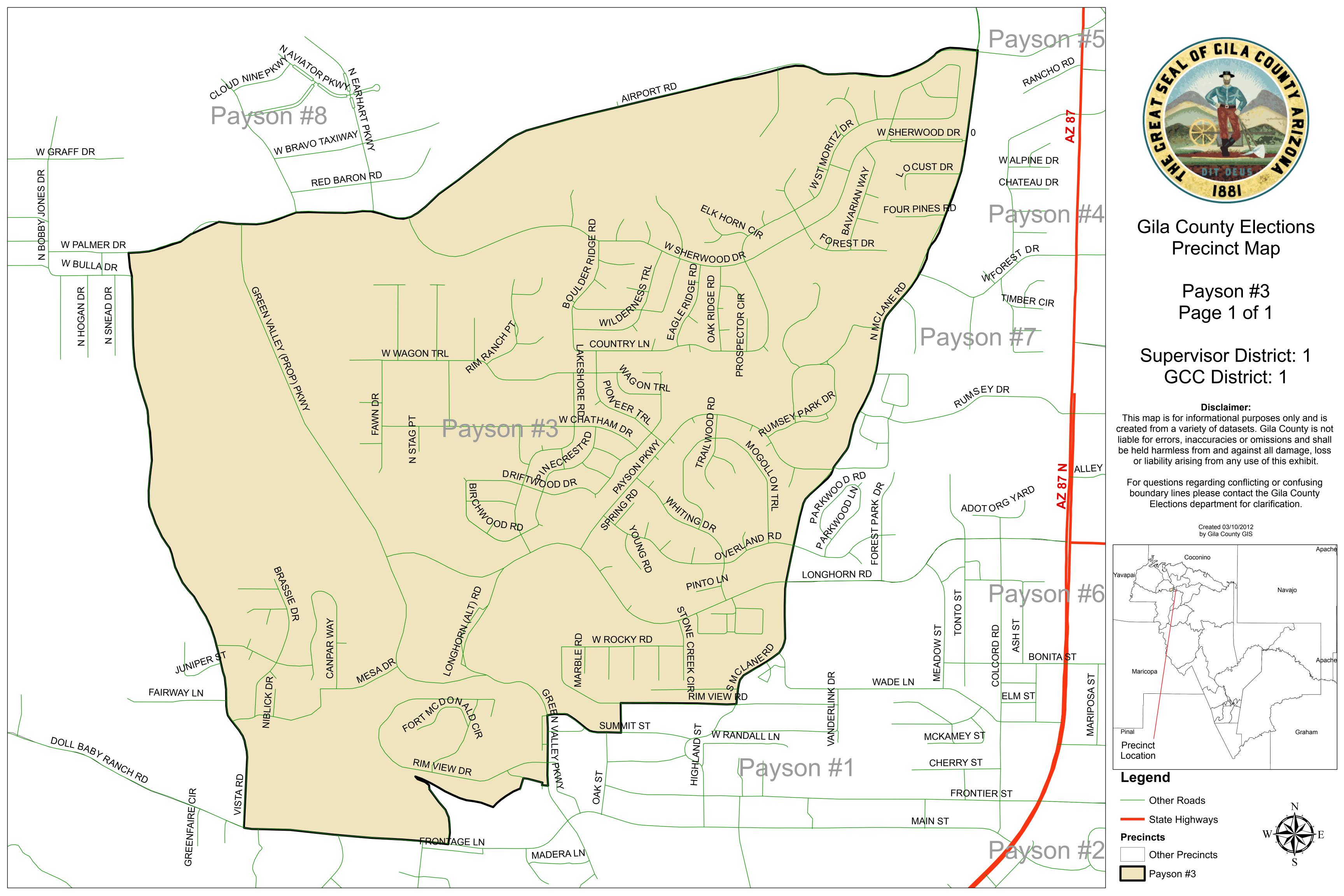


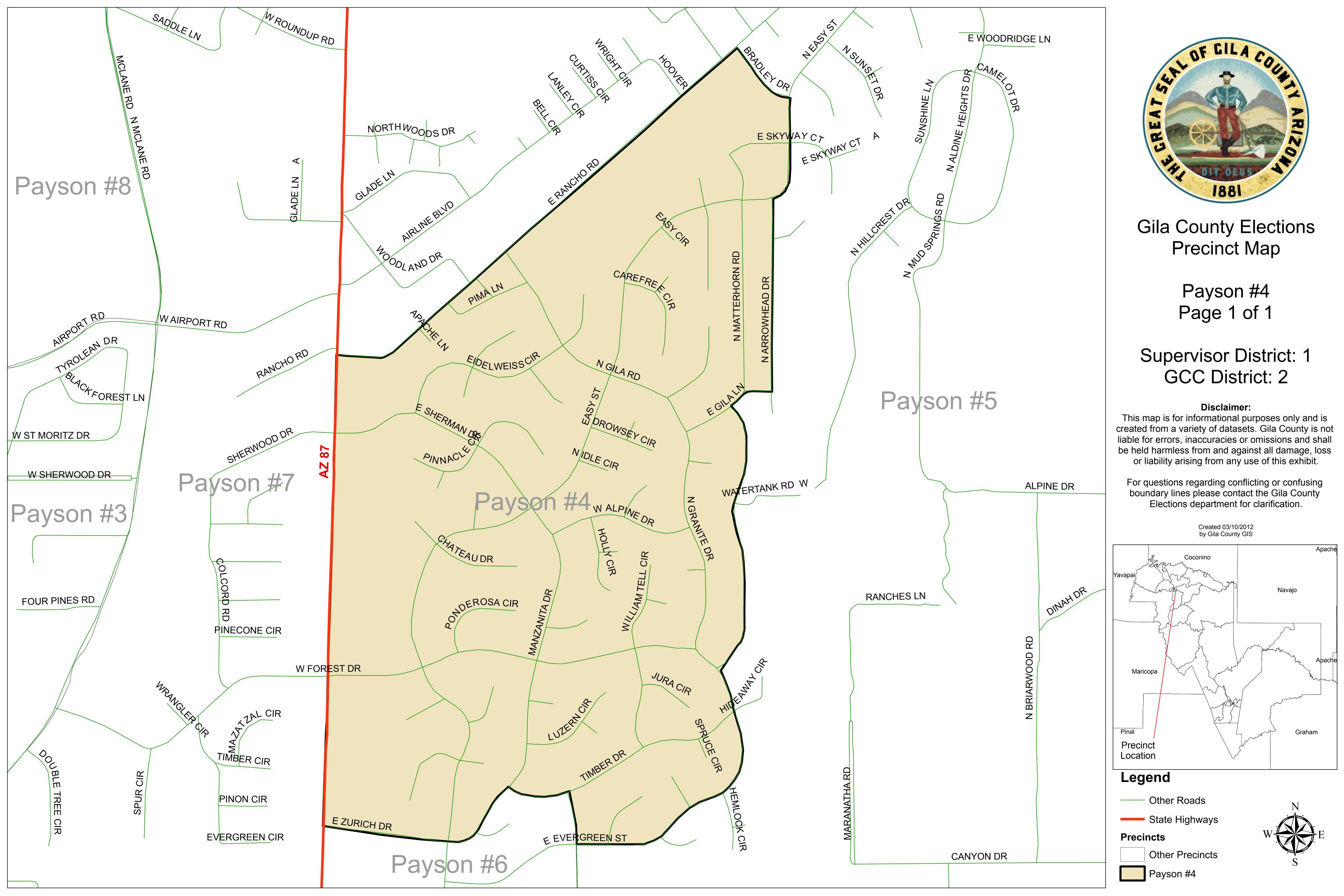


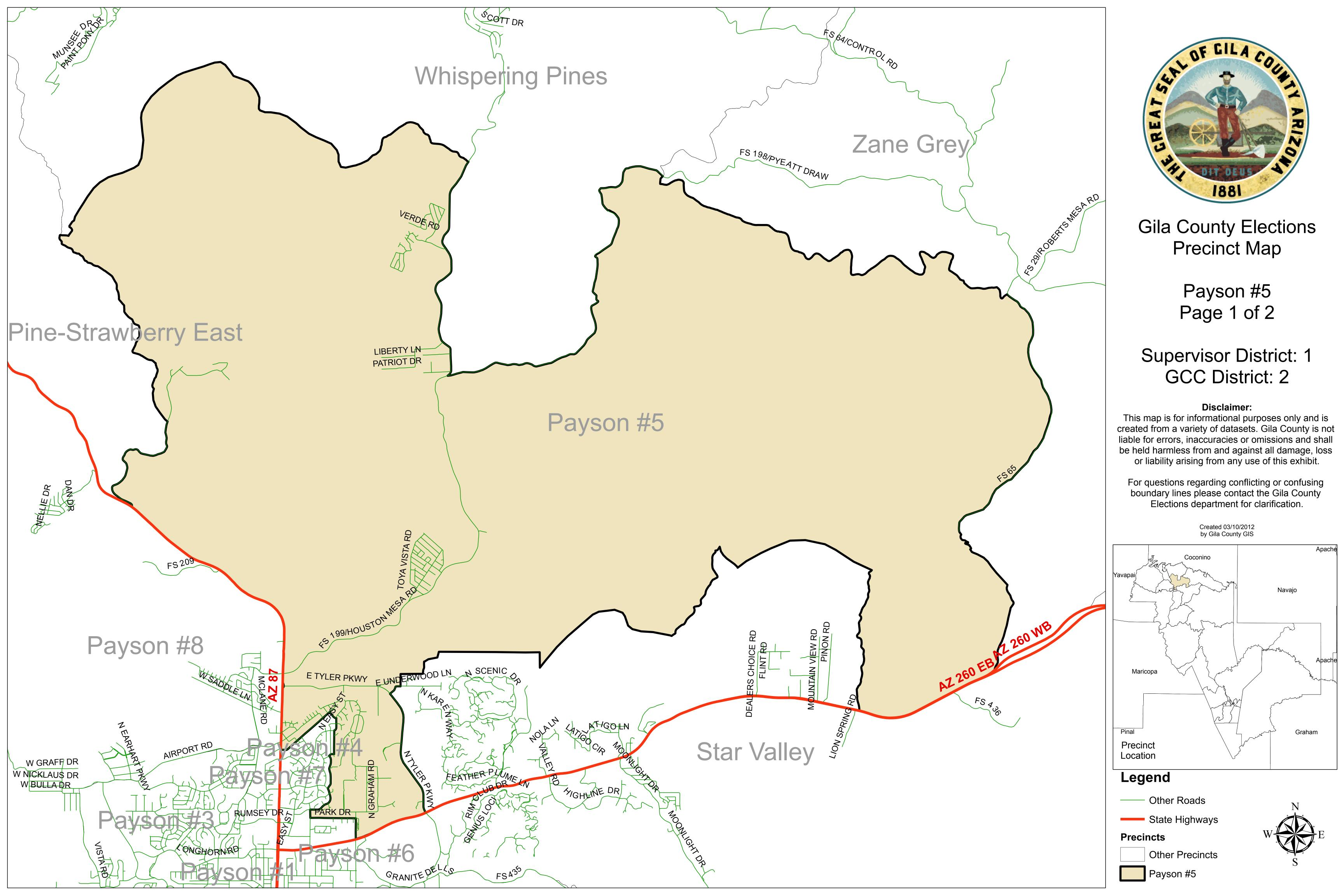


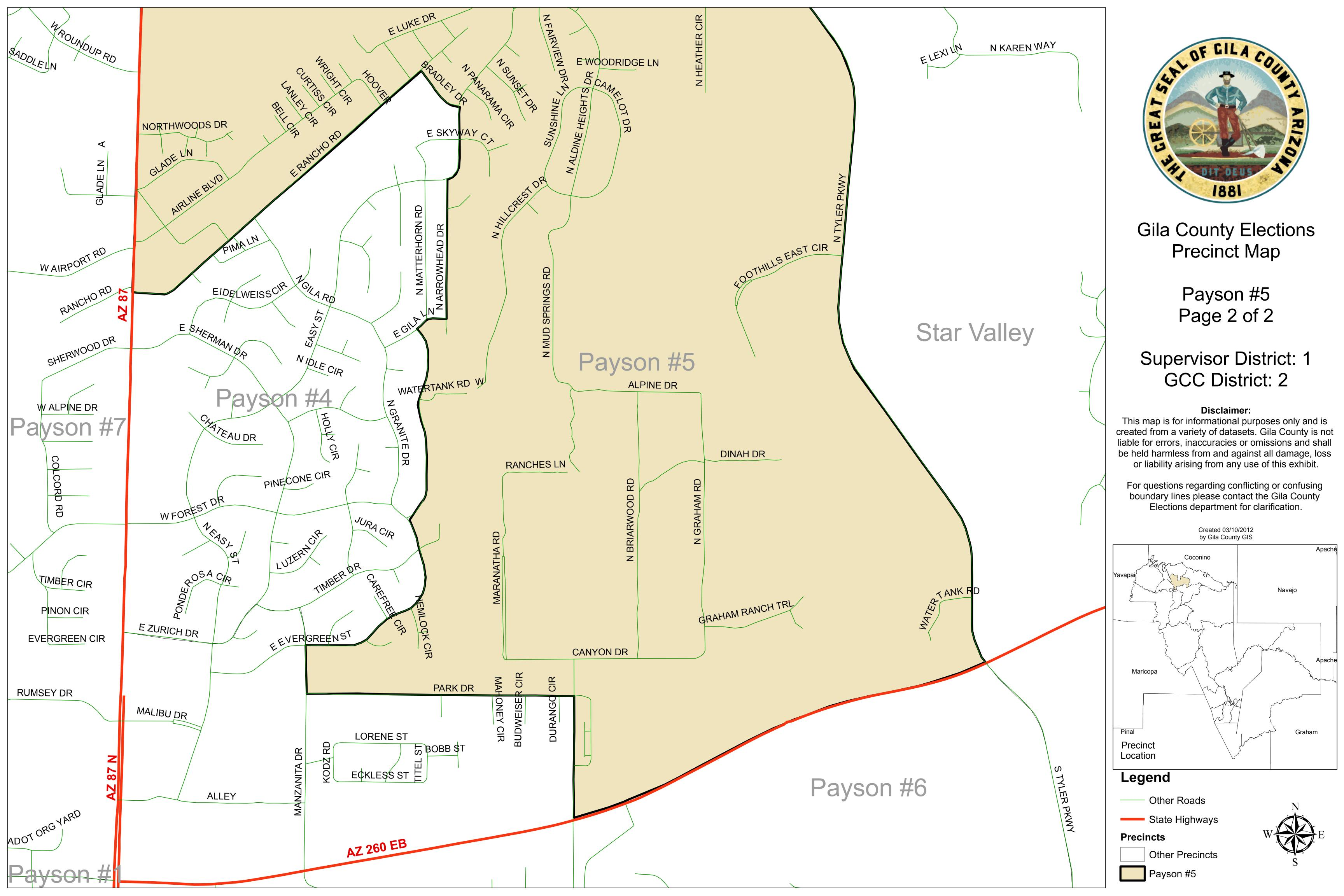


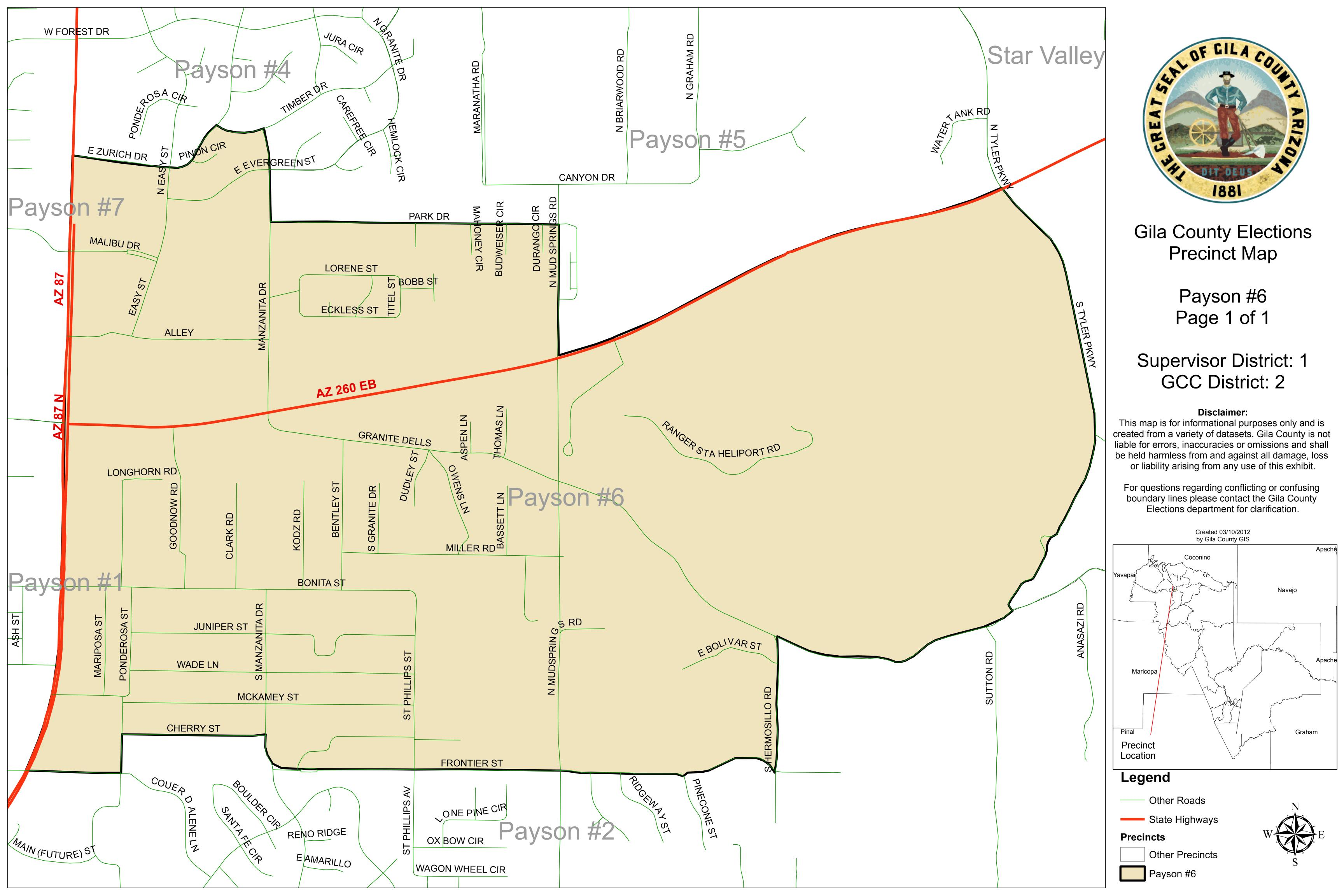


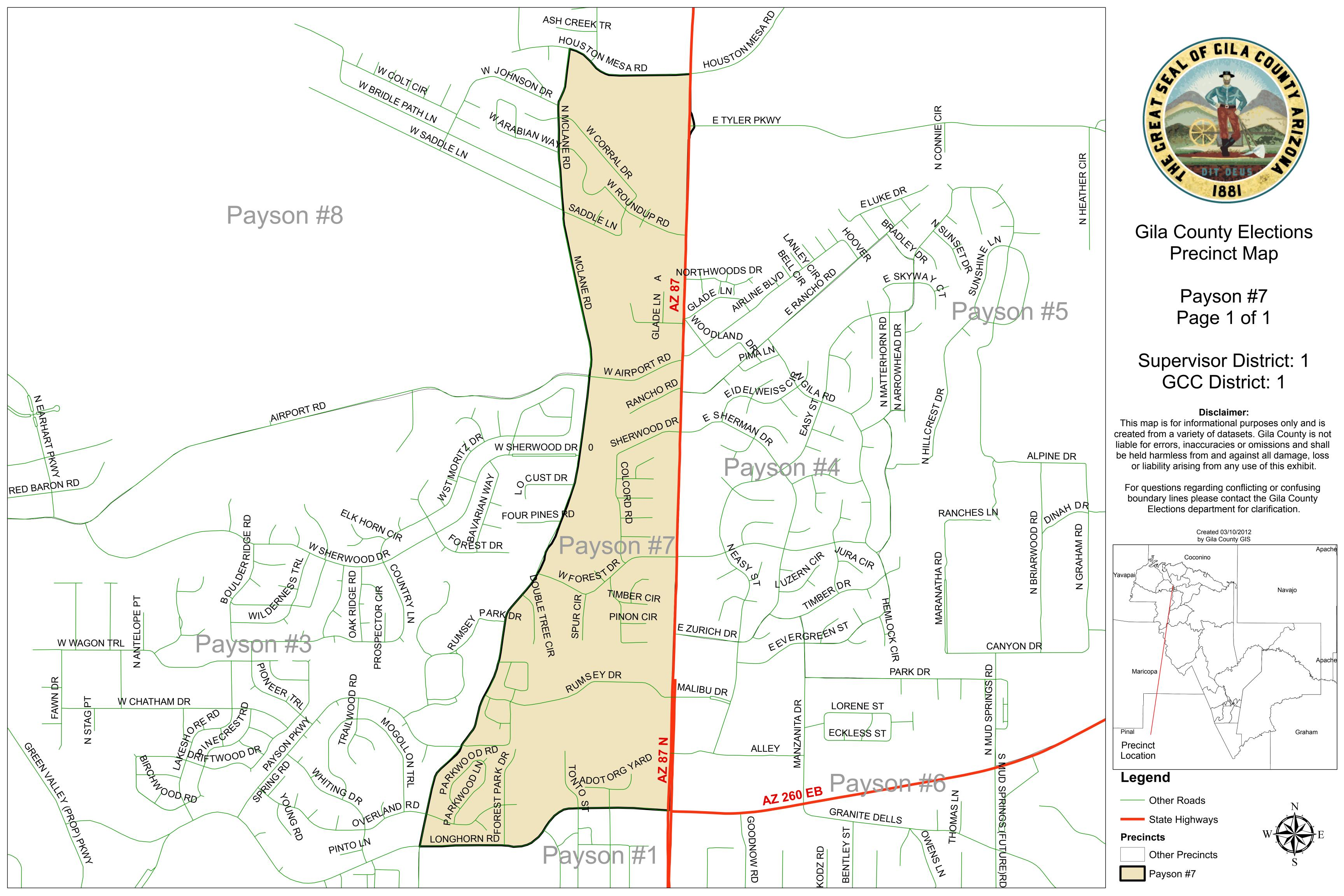


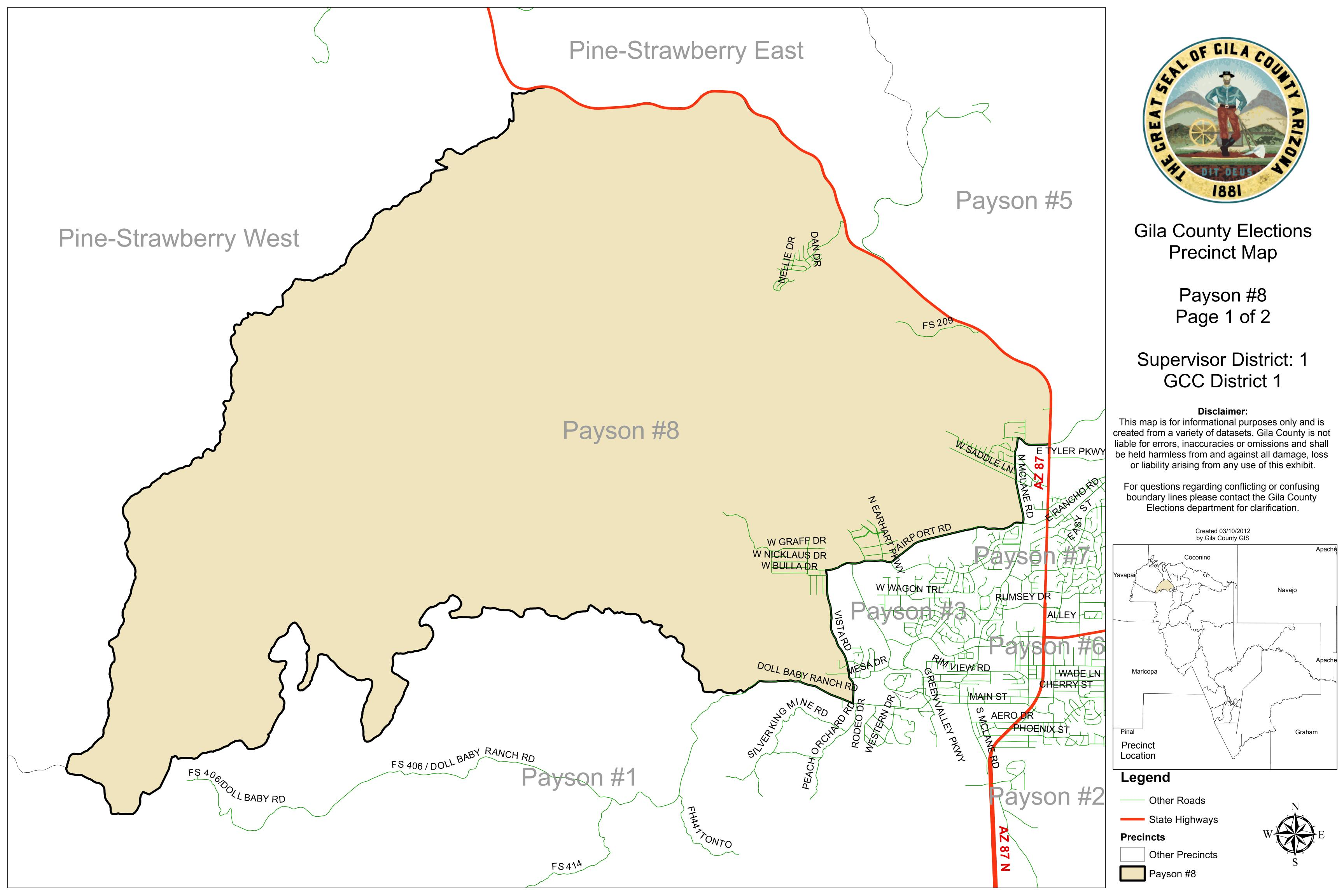


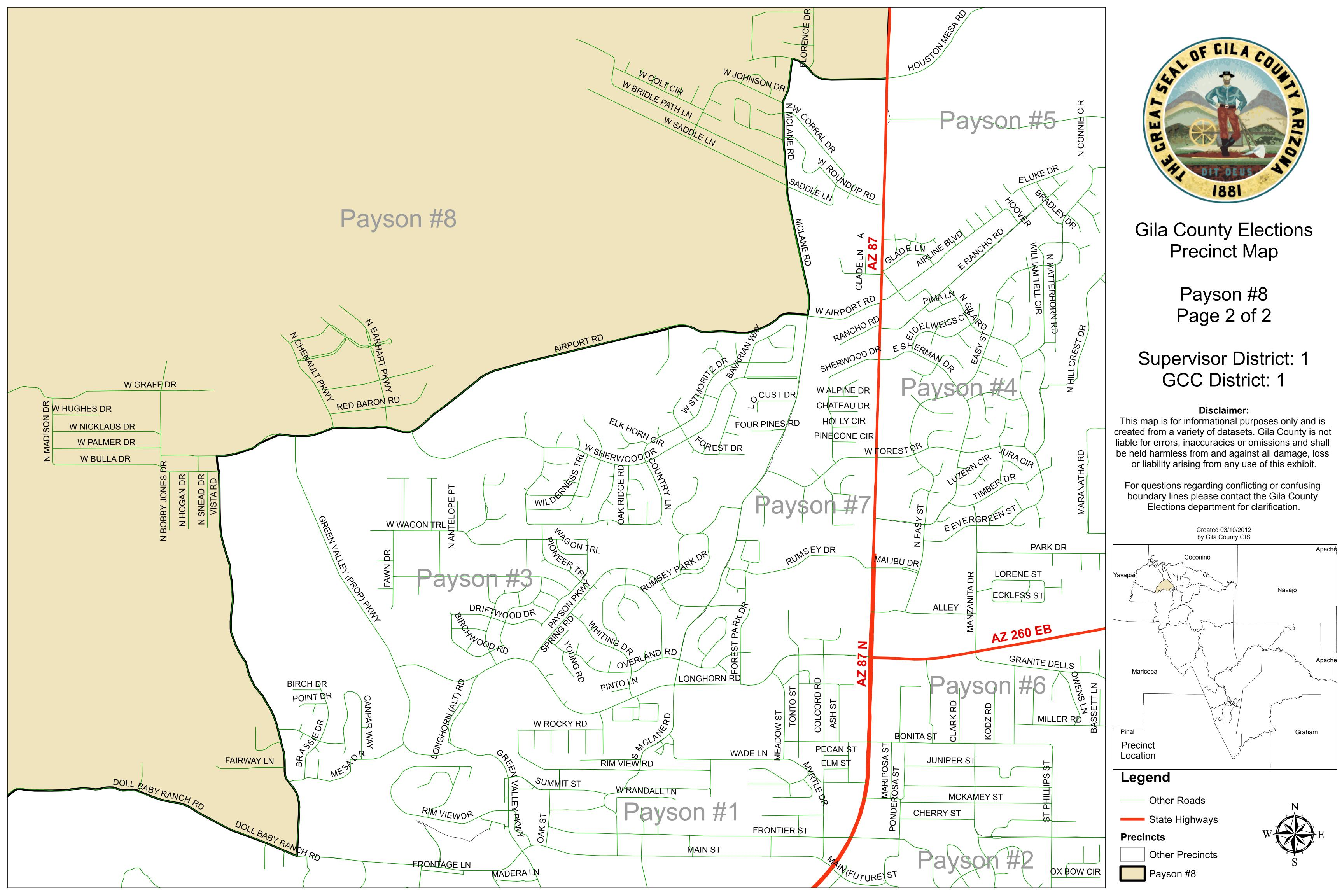


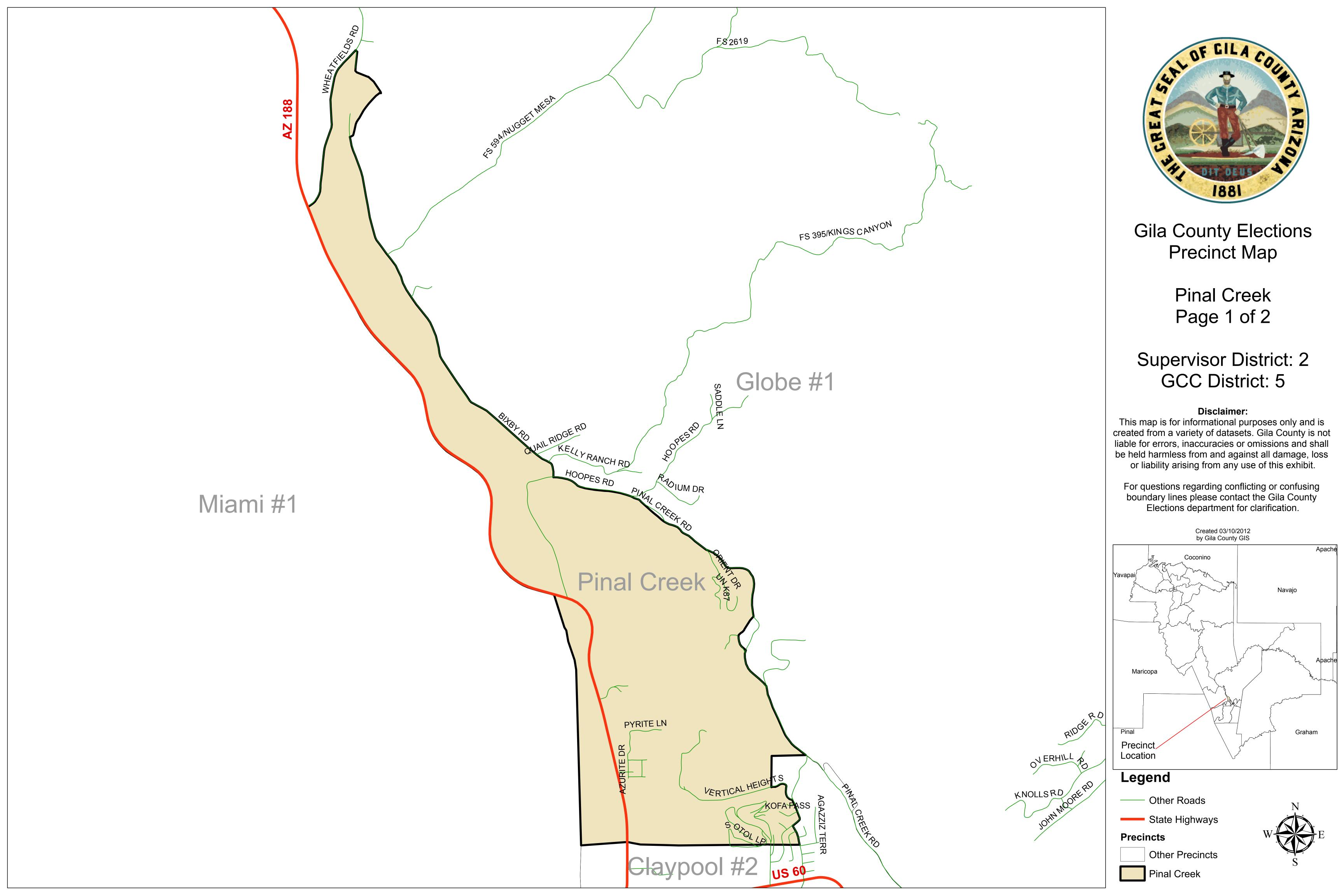


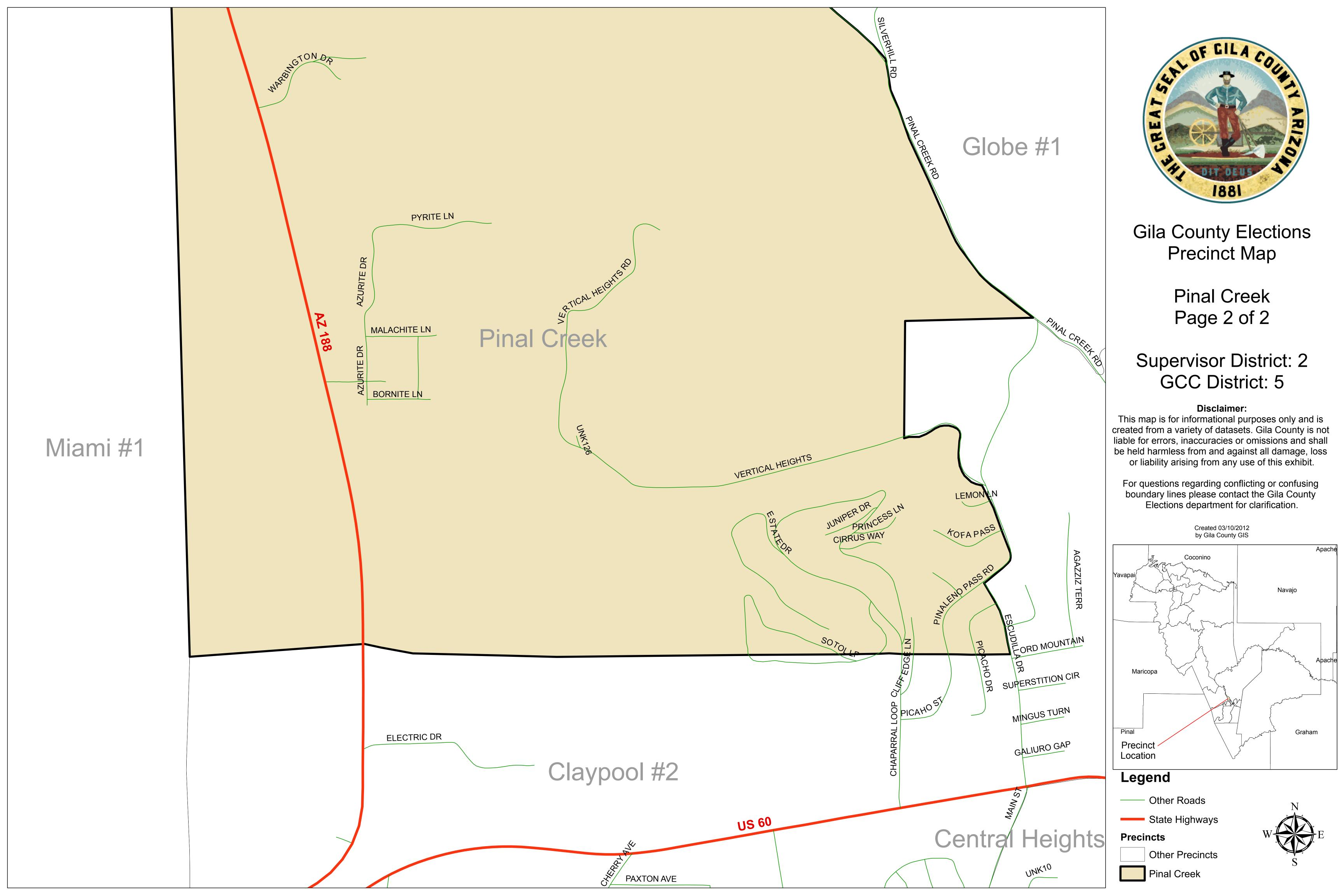


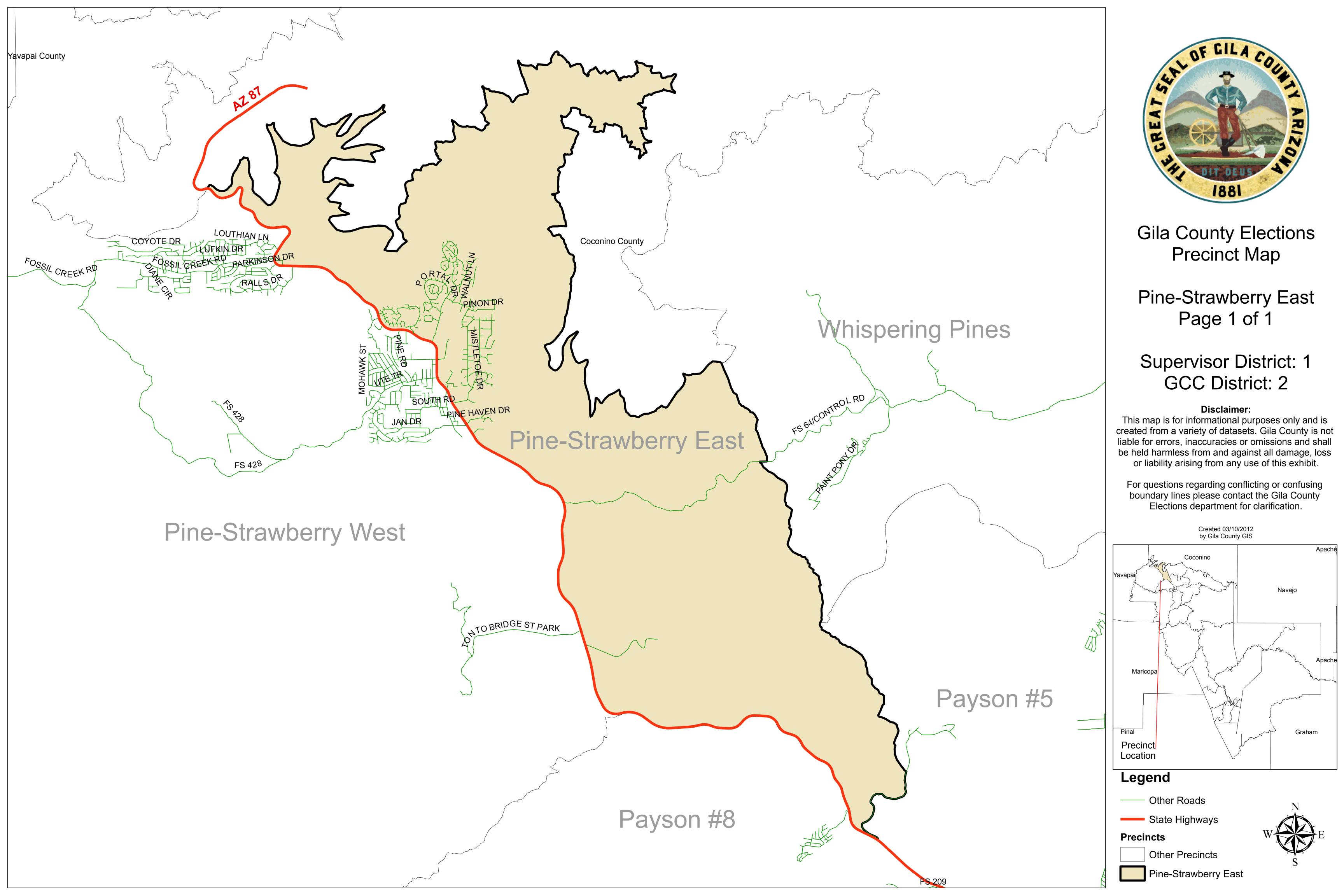


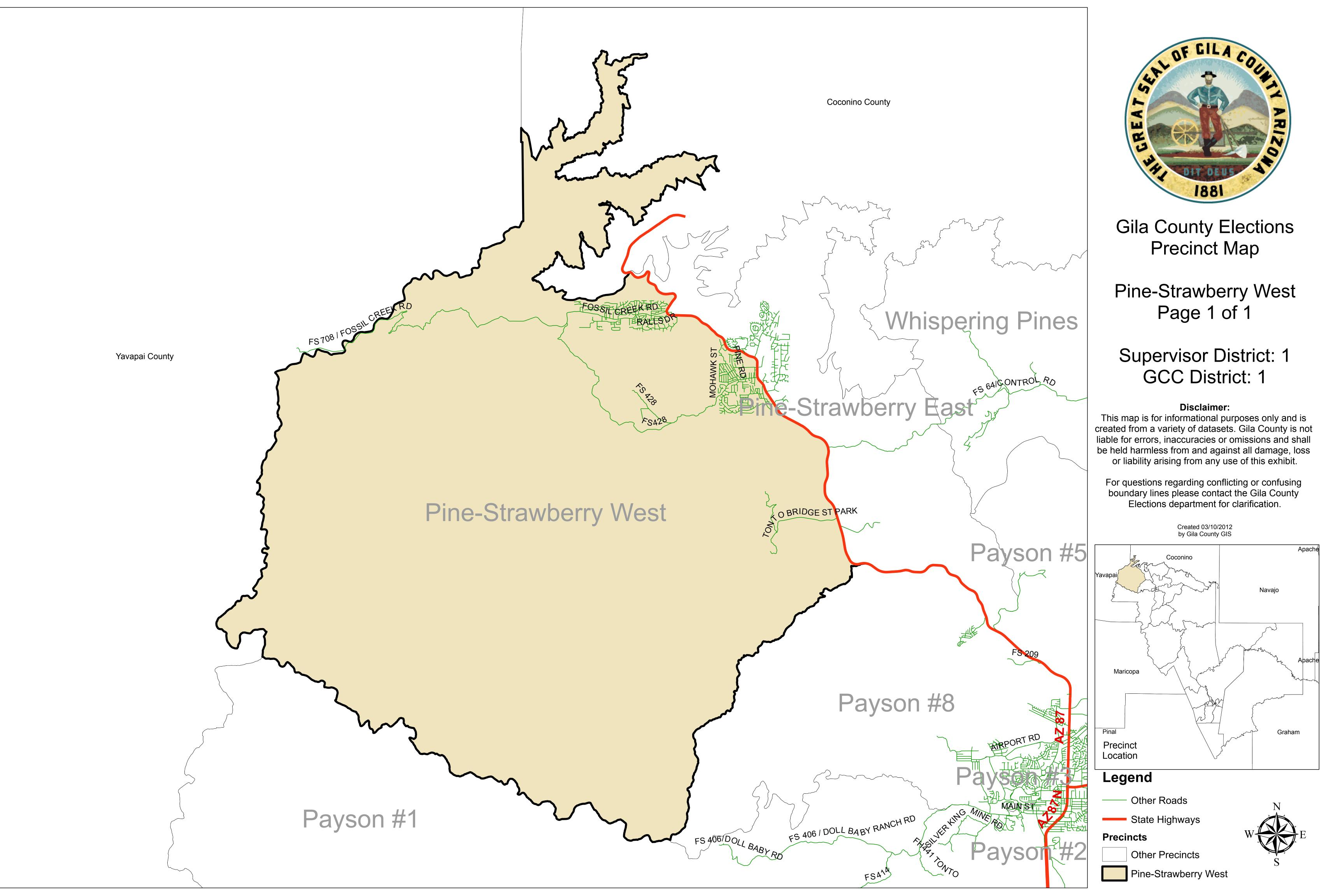


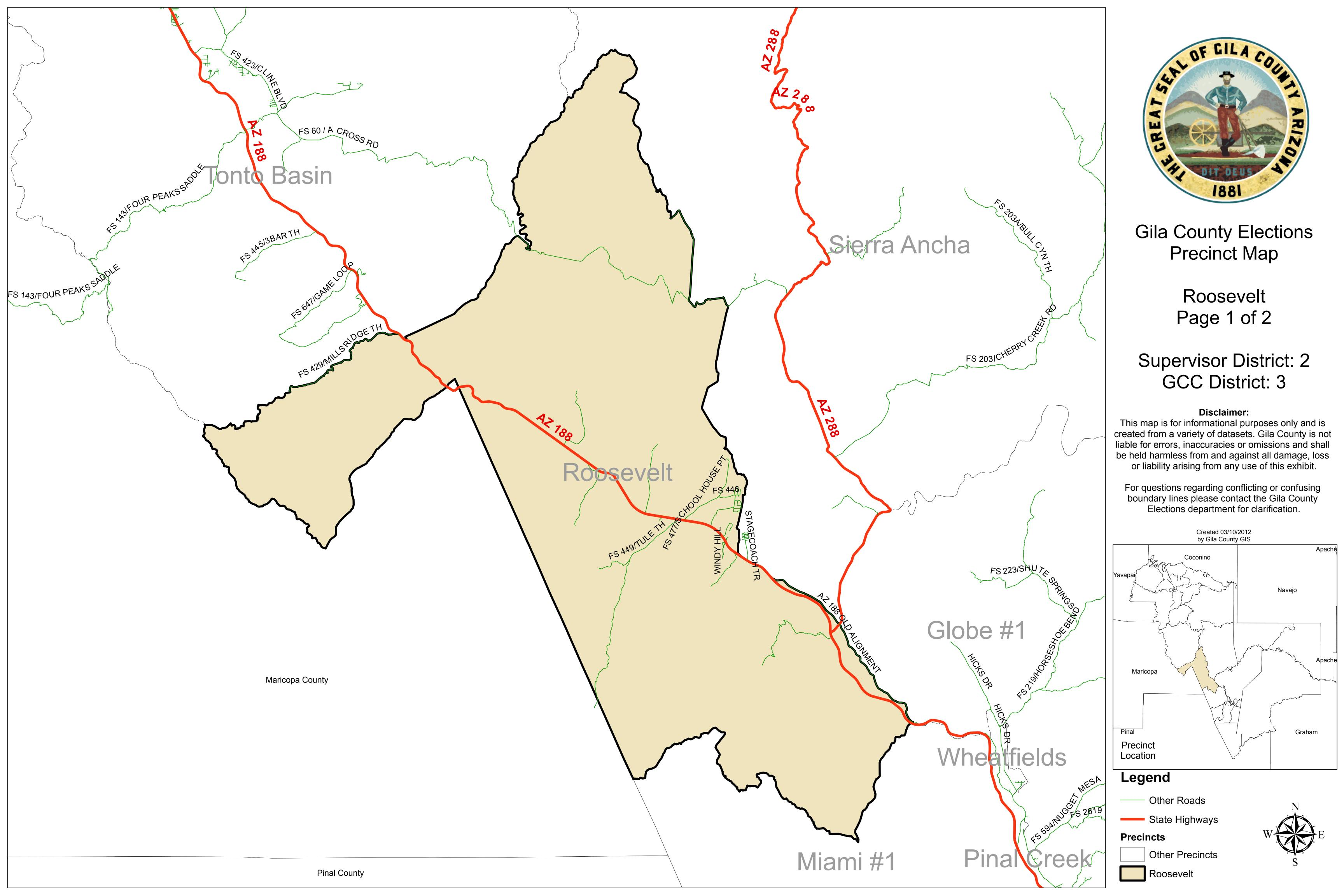


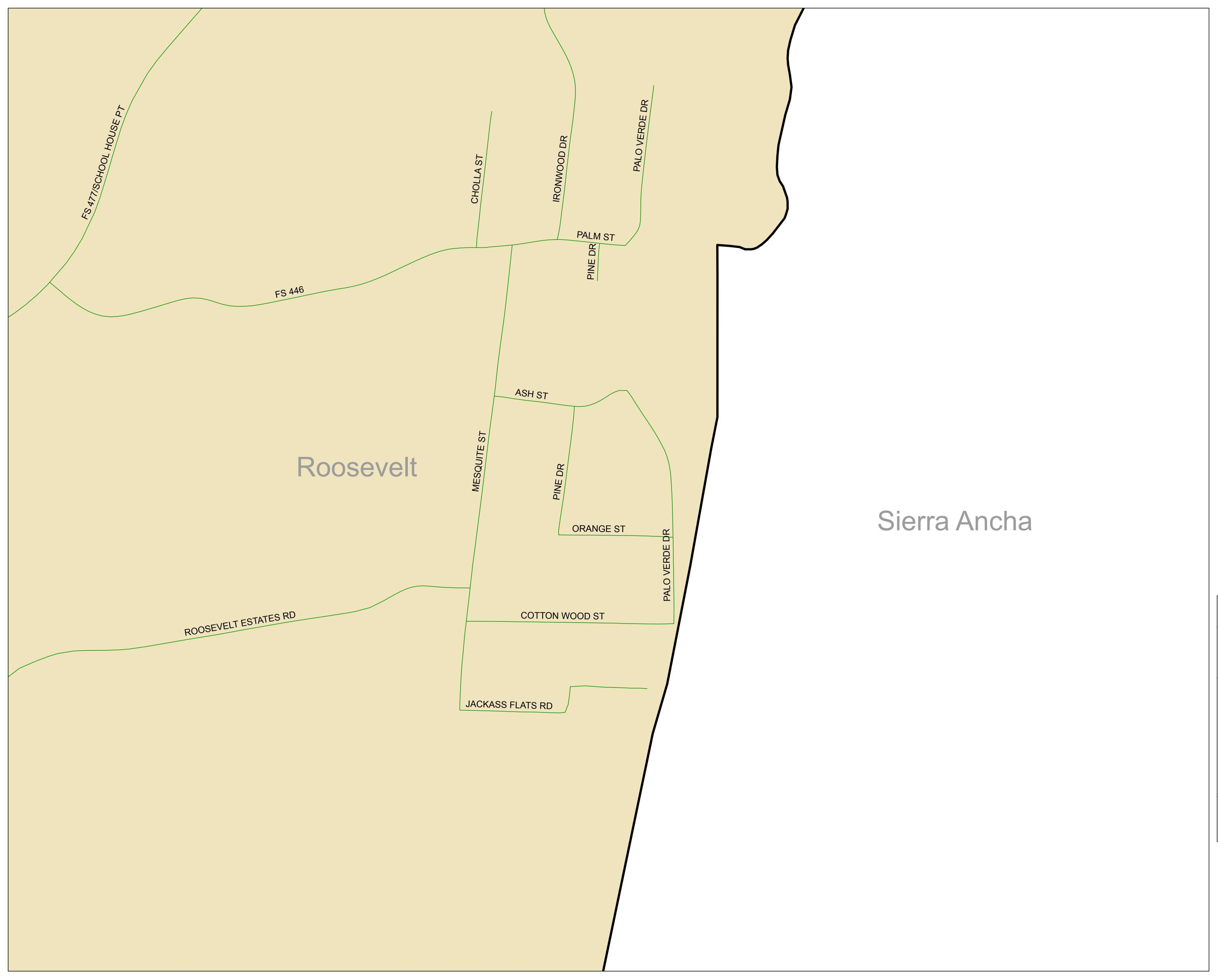














Gila County Elections
Precinct Map

Roosevelt Page 2 of 2

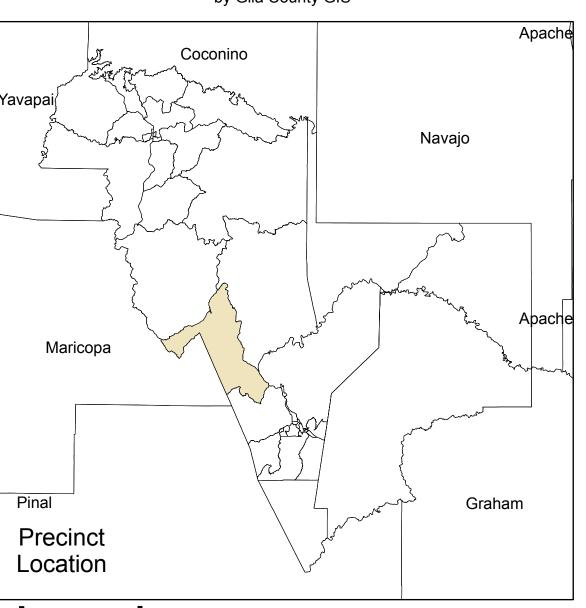
Supervisor District: 2
GCC District: 3

Disclaimer:

This map is for informational purposes only and is created from a variety of datasets. Gila County is not liable for errors, inaccuracies or omissions and shall be held harmless from and against all damage, loss or liability arising from any use of this exhibit.

For questions regarding conflicting or confusing boundary lines please contact the Gila County Elections department for clarification.

Created 03/10/2012 by Gila County GIS



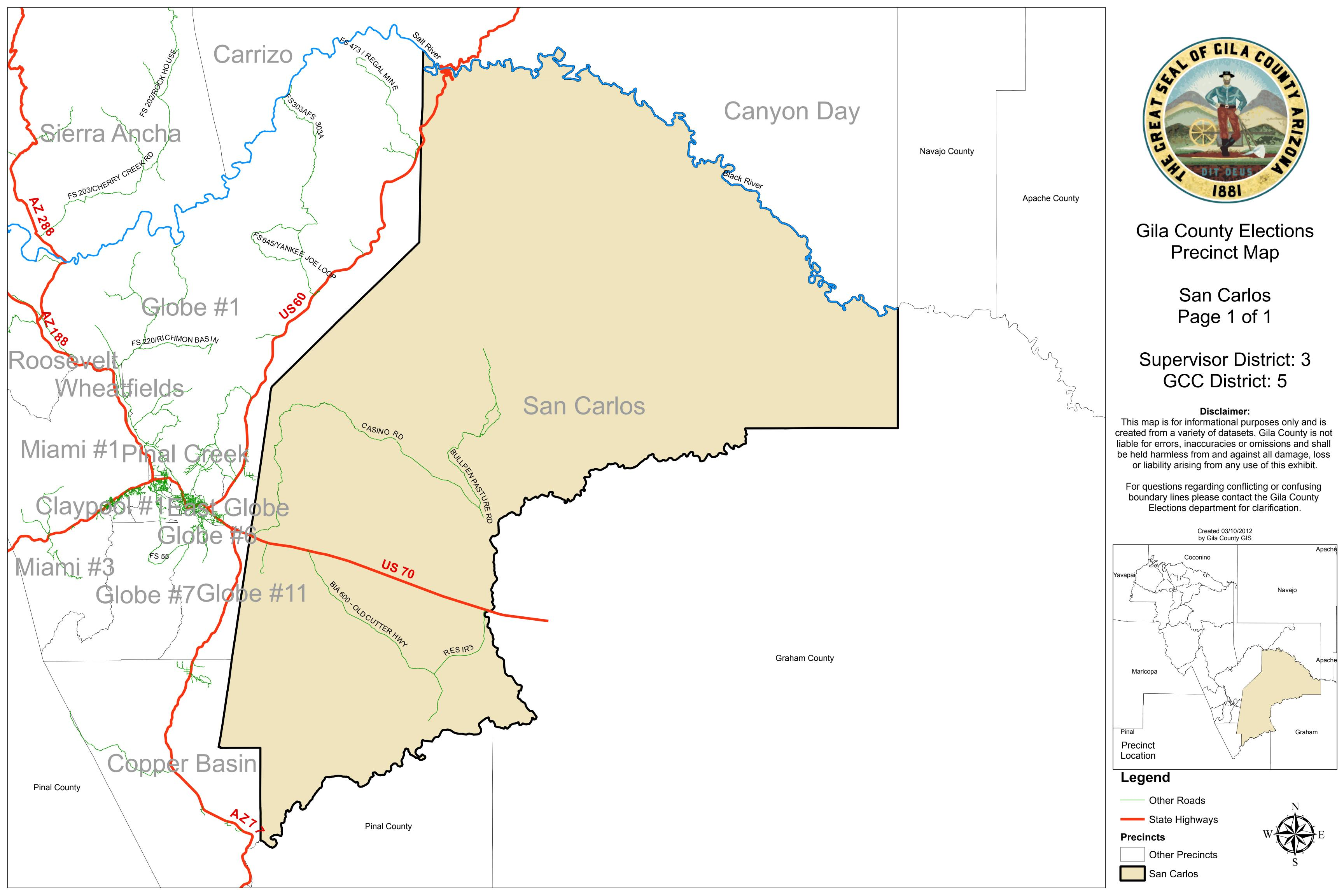
Legend

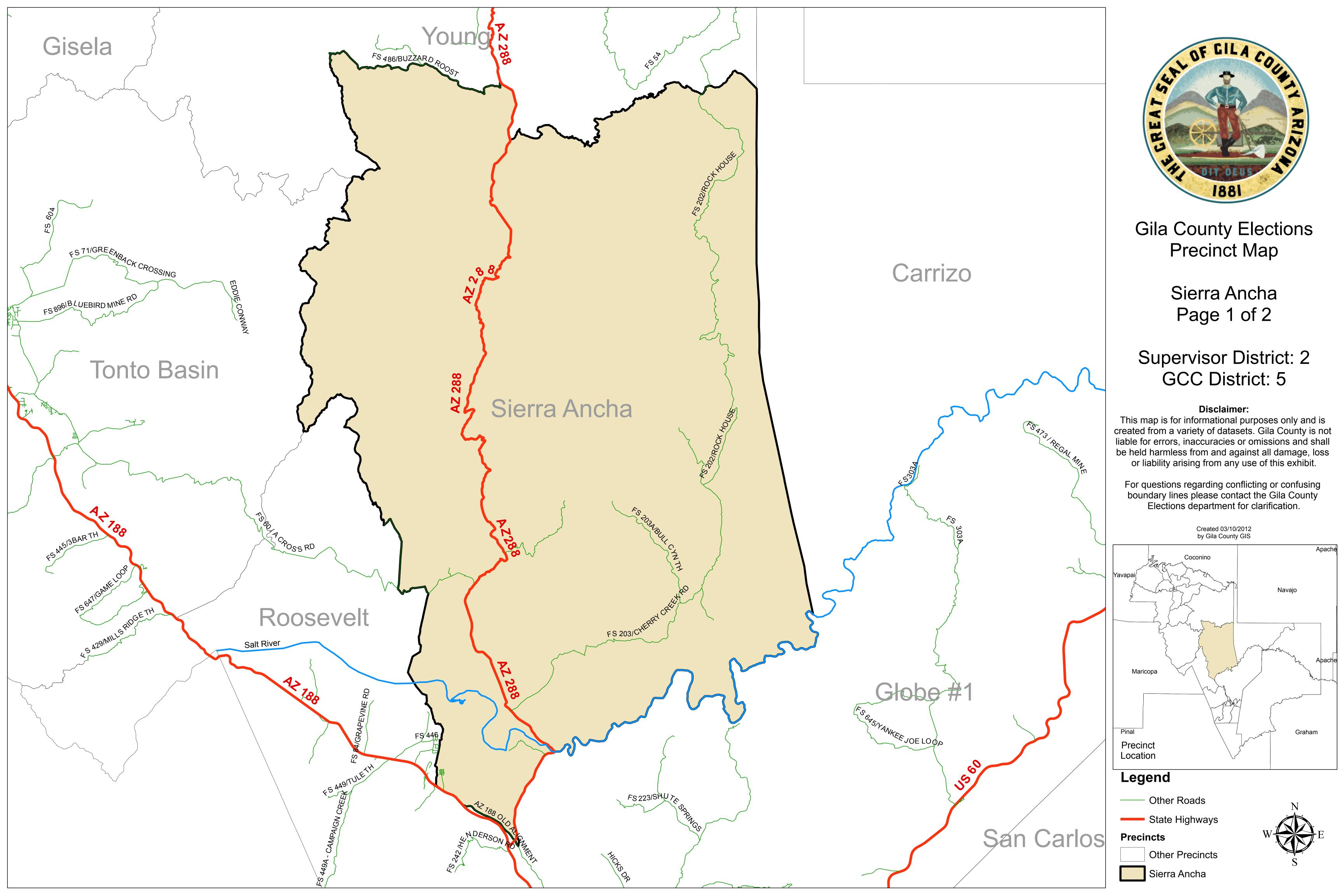


Roosevelt

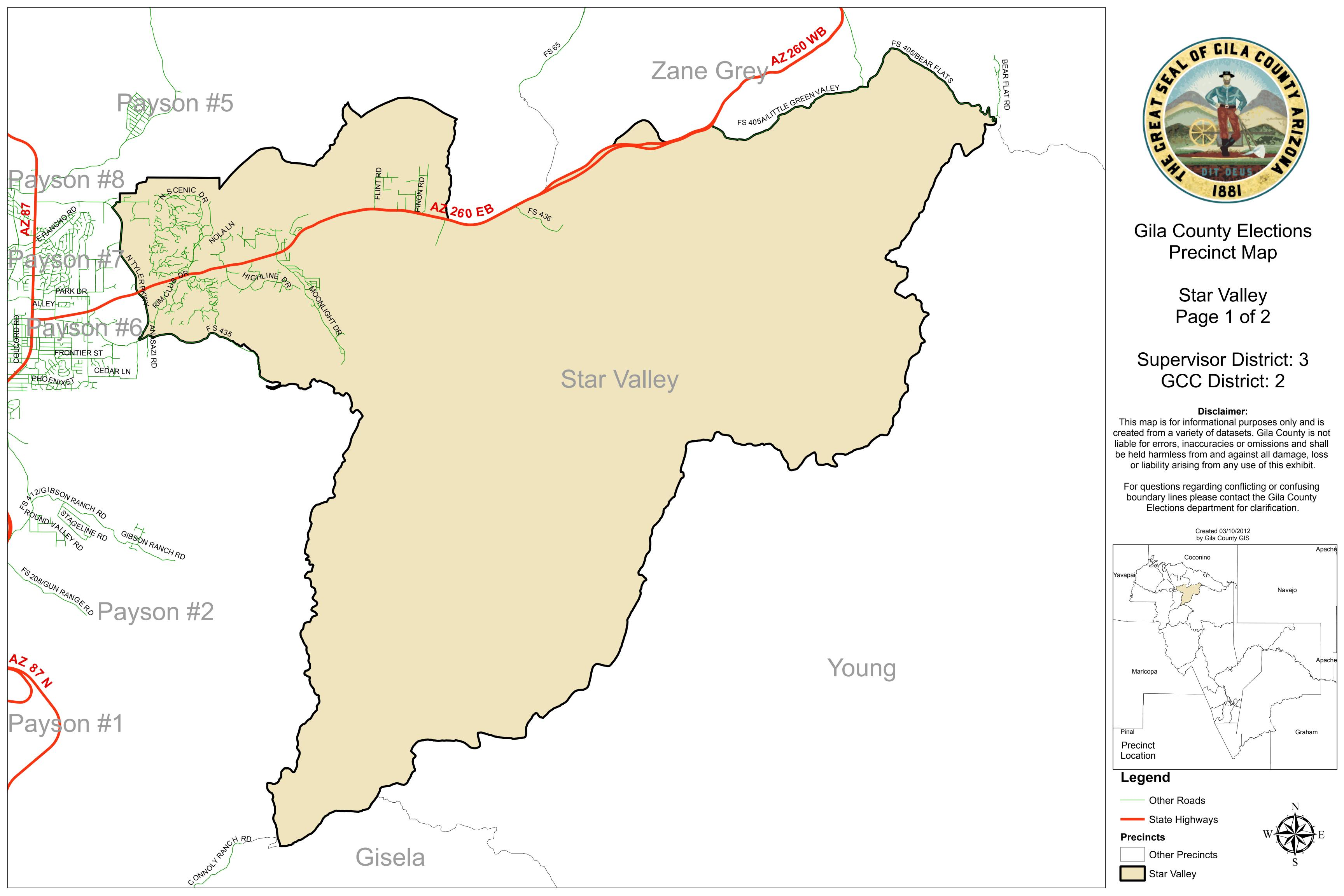
—— Other Roads

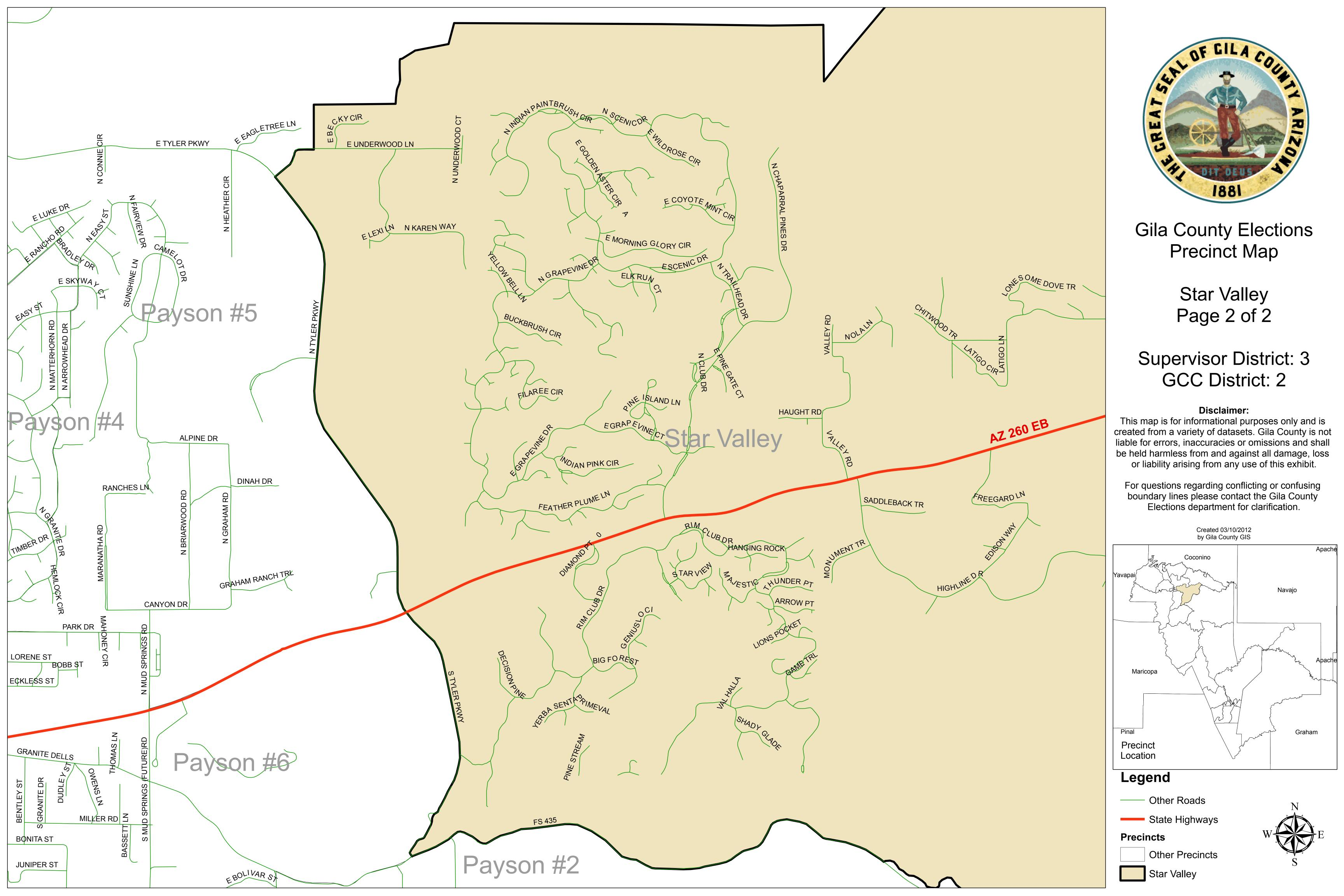


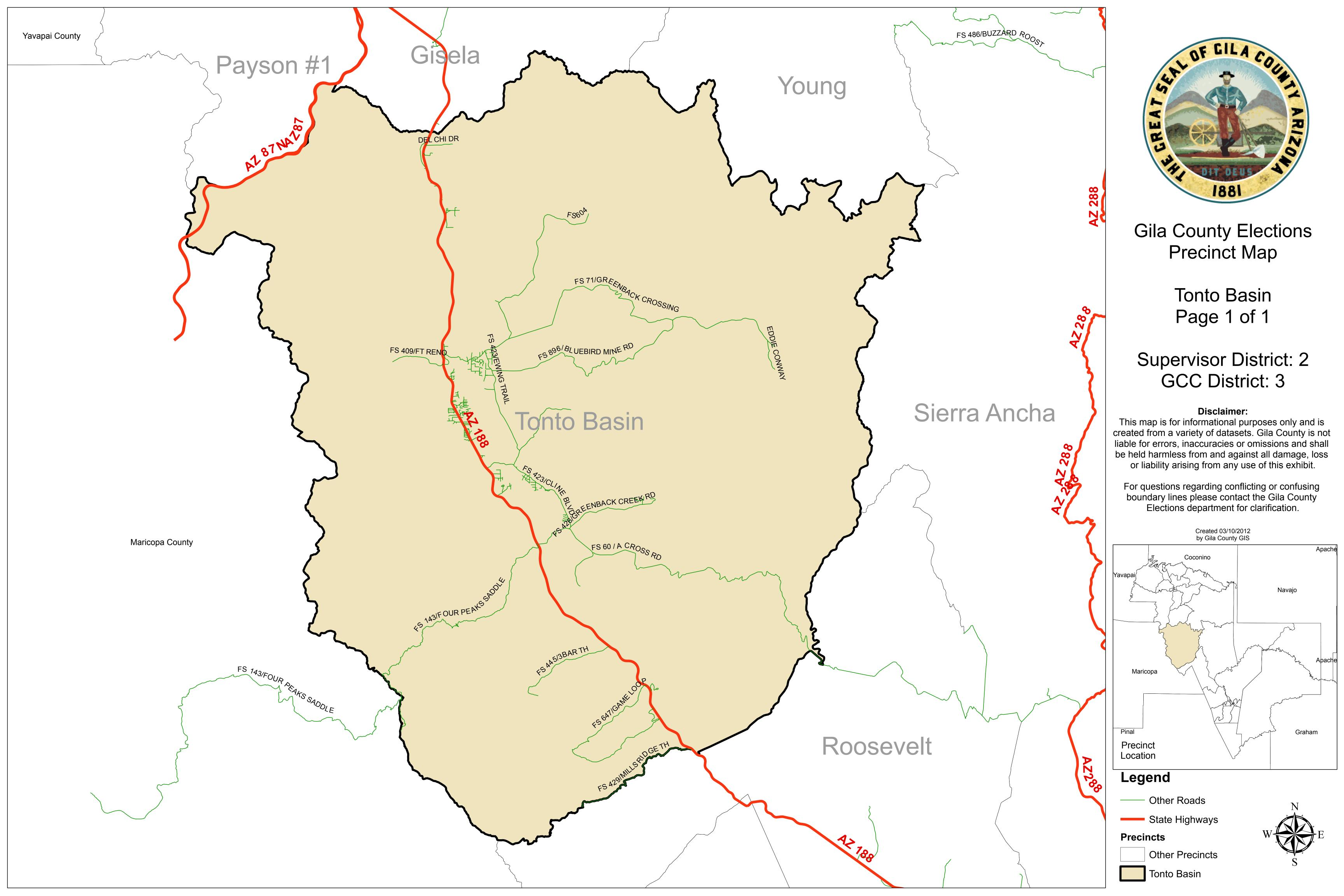
















Gila County Elections
Precinct Map

Wheatfields Page 1 of 1

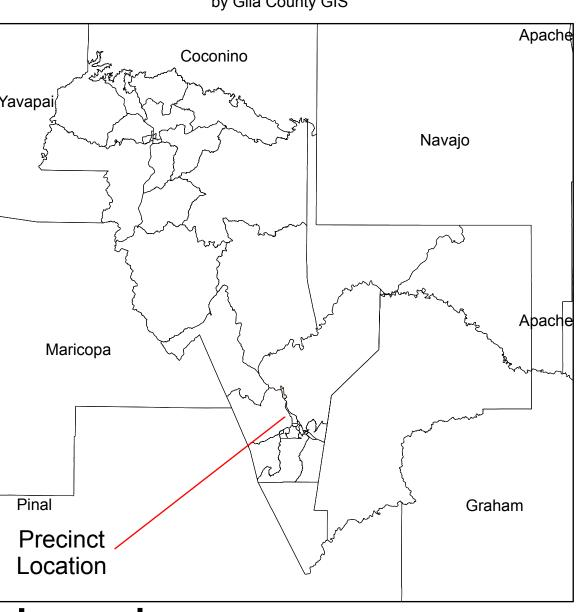
Supervisor District: 2
GCC District: 5

Disclaimer:

This map is for informational purposes only and is created from a variety of datasets. Gila County is not liable for errors, inaccuracies or omissions and shall be held harmless from and against all damage, loss or liability arising from any use of this exhibit.

For questions regarding conflicting or confusing boundary lines please contact the Gila County Elections department for clarification.

Created 03/10/2012 by Gila County GIS



Legend

— Other Roads

State Highways

Precincts

Other Precincts

Wheatfields



